

42° 37'30.08" N, 77° 1'52.51" W

77°2'0"W

77°4'0"W

77°4'0"W **FLOOD HAZARD INFORMATION**

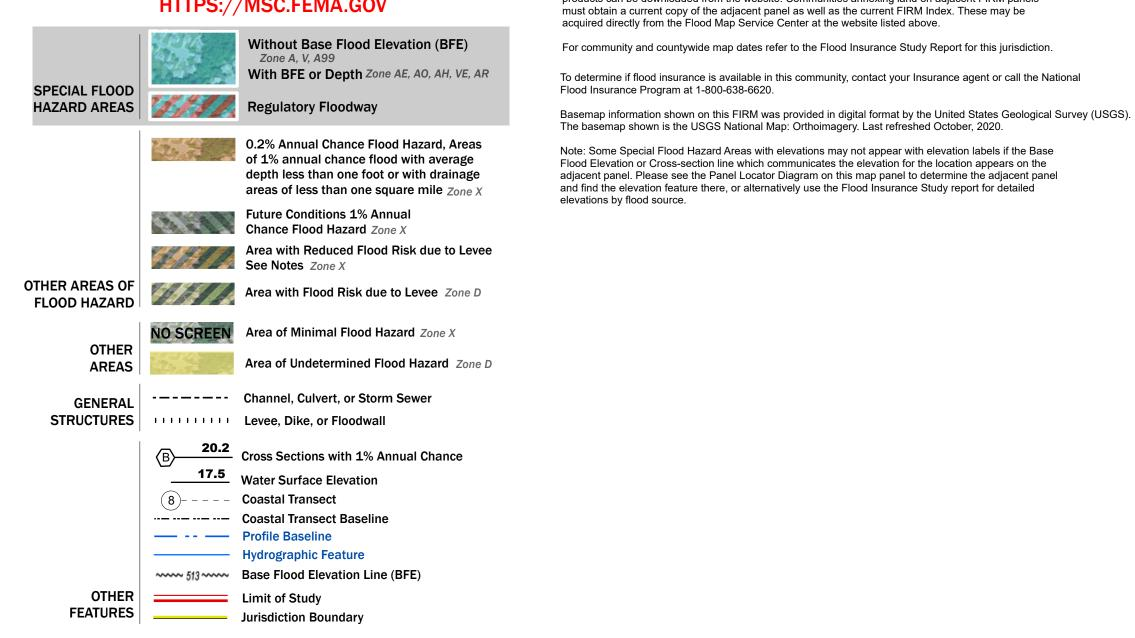
NOTES TO USERS

For information and questions about this Flood Insurance Rate Map (FIRM), available effective flood hazard

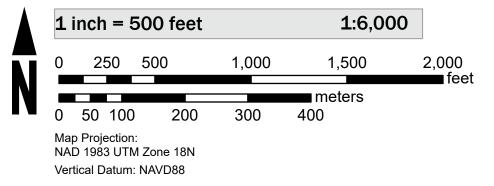
Service Center website at https://msc.fema.gov. Available products may include previously issued Letters of Map Change, a Flood Insurance Study Report, and/or digital versions of this map. Many of these products can be downloaded from the website. Communities annexing land on adjacent FIRM panels

information for your community, or the National Flood Insurance Program (NFIP) in general, please call the FEMA Mapping and Insurance Information eXchange at 1-877-FEMA-MAP (1-877-336-2627) or visit the FEMA Flood Map

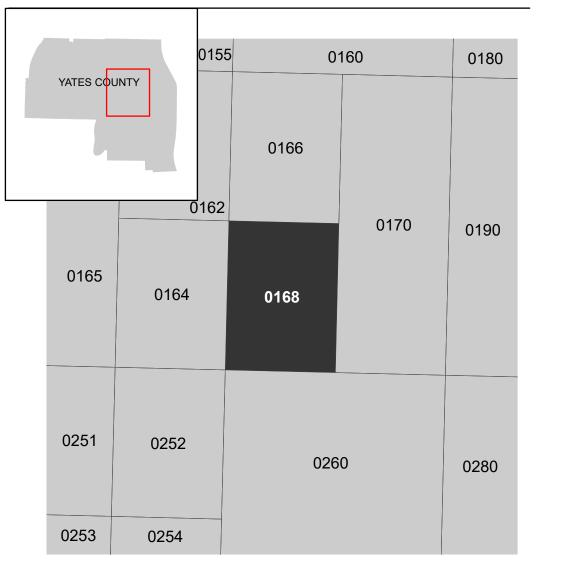
SEE FIS REPORT FOR DETAILED LEGEND AND INDEX MAP FOR FIRM PANEL LAYOUT THE INFORMATION DEPICTED ON THIS MAP AND SUPPORTING DOCUMENTATION ARE ALSO AVAILABLE IN DIGITAL FORMAT AT HTTPS://MSC.FEMA.GOV



SCALE



PANEL LOCATOR



77°2'0"W NATIONAL FLOOD INSURANCE PROGRAM National Flood Insurance Program **FEMA** FLOOD INSURANCE RATE MAP YATES COUNTY **NEW YORK** ALL JURISDICTIONS **Panel Contains:** COMMUNITY NUMBER PANEL SUFFIX VILLAGE OF PENN 360962 YAN TOWN OF MILO 360961 Prelim Issue Date: 05/01/2023

0168 C

0168 C

MAP NUMBER 36123C0168C EFFECTIVE DATE