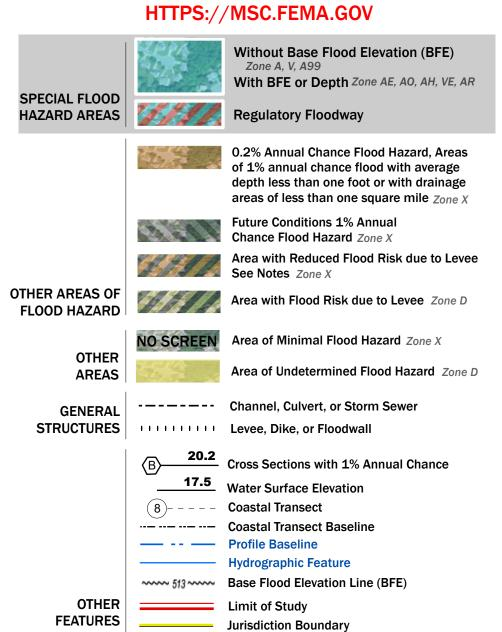
42° 41'15.05" N, 77° 7'30.01" W 42° 41'15.05" N, 77° 5'37.51" W 42° 37'30.03" N, 77° 7'30.01" W 42° 37'30.03" N, **SCALE** FLOOD HAZARD INFORMATION **NOTES TO USERS** NATIONAL FLOOD INSURANCE PROGRAM National Flood Insurance Program For information and questions about this Flood Insurance Rate Map (FIRM), available effective flood hazard 1 inch = 1,000 feet1:12,000 SEE FIS REPORT FOR DETAILED LEGEND AND INDEX MAP FOR FIRM PANEL LAYOUT FEMA information for your community, or the National Flood Insurance Program (NFIP) in general, please call the FEMA Mapping and Insurance Information eXchange at 1-877-FEMA-MAP (1-877-336-2627) or visit the FEMA Flood Map FLOOD INSURANCE RATE MAP THE INFORMATION DEPICTED ON THIS MAP AND SUPPORTING Service Center website at https://msc.fema.gov. Available products may include previously issued Letters of Map Change, a Flood Insurance Study Report, and/or digital versions of this map. Many of these products can be downloaded from the website. Communities annexing land on adjacent FIRM panels 0 500 1,000 2,000 3,000 4,000 DOCUMENTATION ARE ALSO AVAILABLE IN DIGITAL FORMAT AT YATES COUNTY HTTPS://MSC.FEMA.GOV must obtain a current copy of the adjacent panel as well as the current FIRM Index. These may be acquired directly from the Flood Map Service Center at the website listed above. **NEW YORK** ■ meters 420 0 105 210 840 **ALL JURISDICTIONS** Without Base Flood Elevation (BFE) For community and countywide map dates refer to the Flood Insurance Study Report for this jurisdiction. Map Projection: Zone A, V, A99 NAD 1983 UTM Zone 18N With BFE or Depth Zone AE, AO, AH, VE, AR To determine if flood insurance is available in this community, contact your Insurance agent or call the National Vertical Datum: NAVD88

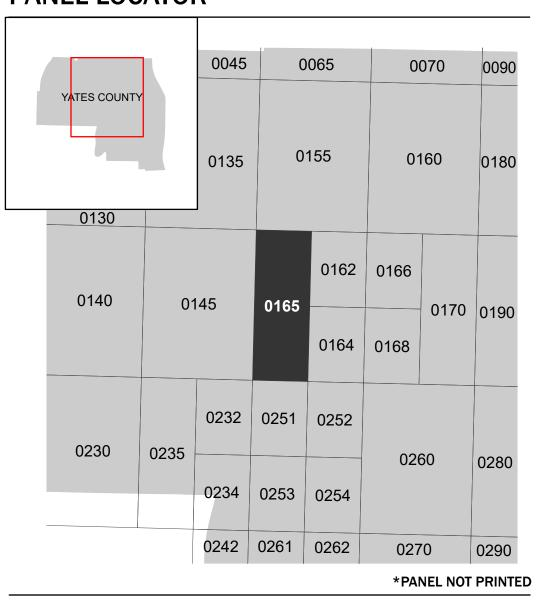


Flood Insurance Program at 1-800-638-6620.

Basemap information shown on this FIRM was provided in digital format by the United States Geological Survey (USGS). The basemap shown is the USGS National Map: Orthoimagery. Last refreshed October, 2020.

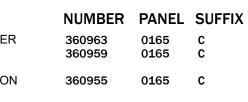
Note: Some Special Flood Hazard Areas with elevations may not appear with elevation labels if the Base Flood Elevation or Cross-section line which communicates the elevation for the location appears on the adjacent panel. Please see the Panel Locator Diagram on this map panel to determine the adjacent panel and find the elevation feature there, or alternatively use the Flood Insurance Study report for detailed elevations by flood source.

PANEL LOCATOR



Panel Contains:





MAP NUMBER 36123C0165C EFFECTIVE DATE **Prelim Issue Date: 05/01/2023**