

42° 41'15.09" N, 77° 5'37.51" W

42° 39'22.55" N, 77° 5'37.51" W

77°4'0"W

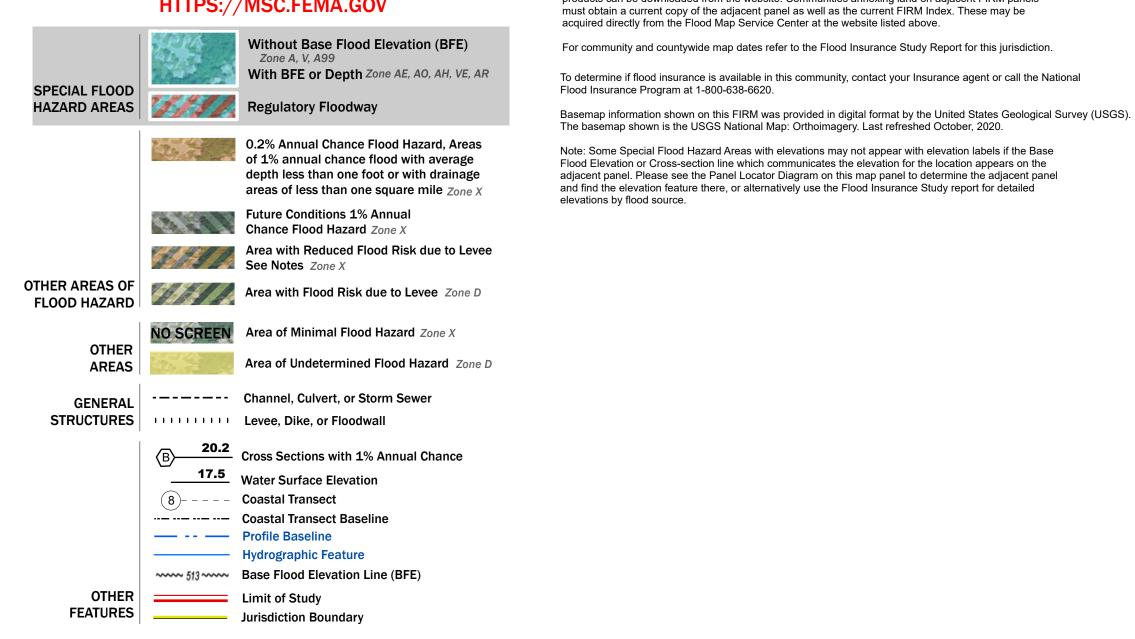
## **FLOOD HAZARD INFORMATION**

## **NOTES TO USERS**


For information and questions about this Flood Insurance Rate Map (FIRM), available effective flood hazard

information for your community, or the National Flood Insurance Program (NFIP) in general, please call the FEMA Mapping and Insurance Information eXchange at 1-877-FEMA-MAP (1-877-336-2627) or visit the FEMA Flood Map Service Center website at https://msc.fema.gov. Available products may include previously issued Letters of Map Change, a Flood Insurance Study Report, and/or digital versions of this map. Many of these products can be downloaded from the website. Communities annexing land on adjacent FIRM panels

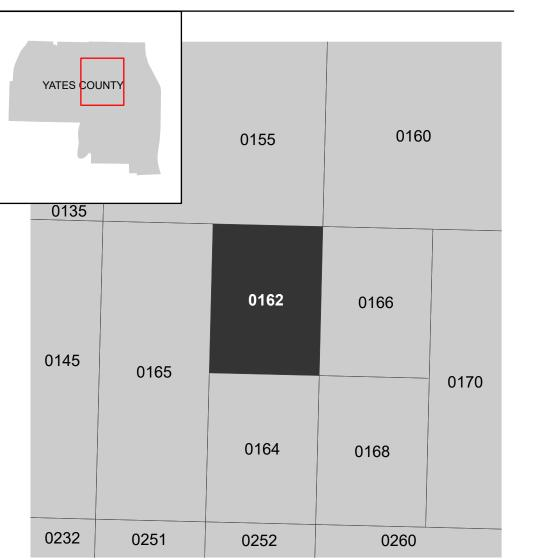
SEE FIS REPORT FOR DETAILED LEGEND AND INDEX MAP FOR FIRM PANEL LAYOUT THE INFORMATION DEPICTED ON THIS MAP AND SUPPORTING DOCUMENTATION ARE ALSO AVAILABLE IN DIGITAL FORMAT AT HTTPS://MSC.FEMA.GOV



# SCALE



## PANEL LOCATOR



### NATIONAL FLOOD INSURANCE PROGRAM FLOOD INSURANCE RATE MAP

YATES COUNTY **NEW YORK** ALL JURISDICTIONS



#### **Panel Contains:**

National Flood Insurance Program

S FEMA

COMMUNITY	NUMBER	PANEL	SUFFIX
VILLAGE OF PENN YAN	360962	0162	С
TOWN OF JERUSALEM	360959	0162	С
TOWN OF BENTON	360955	0162	С

MAP NUMBER 36123C0162C EFFECTIVE DATE Prelim Issue Date: 05/01/2023