


products, or the National Flood Insurance Program (NFIP) in general, please call the FEMA Mapping and Insurance eXchange at 1-877-FEMA-MAP (1-877-336-2627) or visit the FEMA Flood Map Service Center website at https://msc.fema.gov. Available products may include previously issued Letters of Map Change, a Flood Insurance Study Report, and/or digital versions of this map. Many of these products can be ordered or obtained directly from the website.

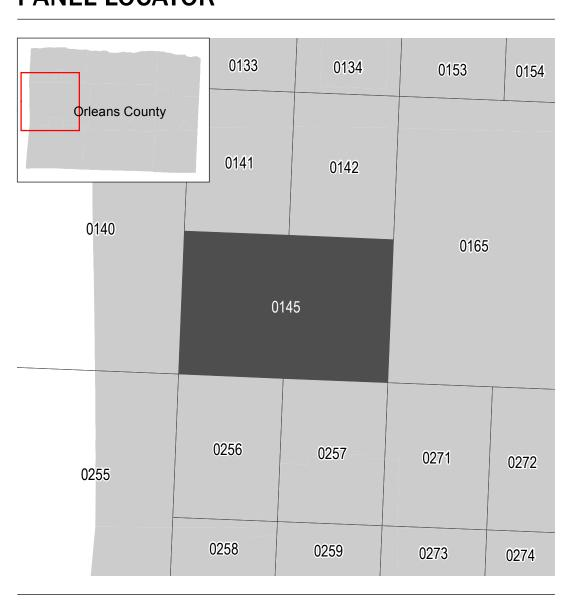
Communities annexing land on adjacent FIRM panels must obtain a current copy of the adjacent panel as well as the current FIRM Index. These may be ordered directly from the Flood Map Service Center at the number listed

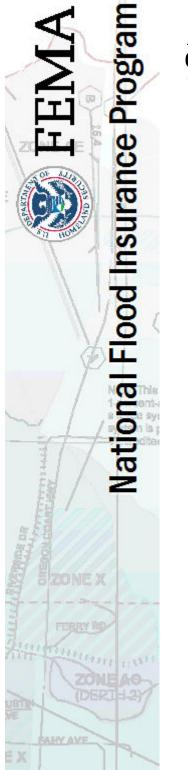
For community and countywide map dates refer to the Flood Insurance Study Report for this jurisdiction. To determine if flood insurance is available in this community, contact your Insurance agent or call the National

Flood Insurance Program at 1-800-638-6620. Basemap information shown on this FIRM was provided by New York State Office of Information Technology Services. photogrametrically compiled at a scale of 1:24,000 from aerial photography dated 2015.



PANEL LOCATOR





FLOOD INSURANCE RATE MAP

ORLEANS COUNTY, NEW YORK All Jurisdictions

PANEL 145 OF 365



Panel Contains:

COMMUNITY RIDGEWAY, TOWN OF

NUMBER PANEL SUFFIX 0145

PRELIMINARY JULY 17 2023

> **VERSION NUMBER** 2.5.3.6 MAP NUMBER 36073C0145D **EFFECTIVE DATE**