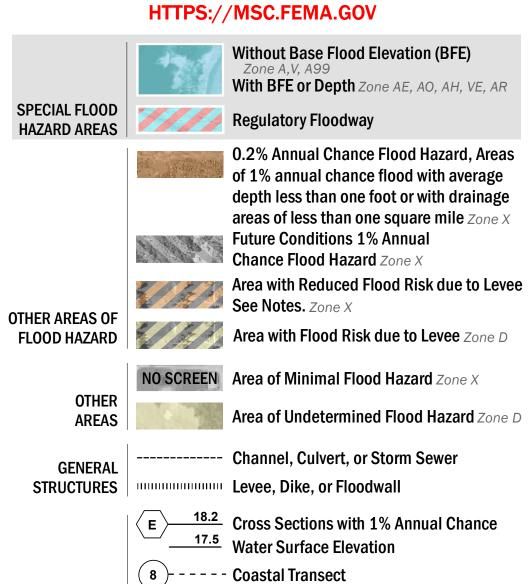


SEE FIS REPORT FOR DETAILED LEGEND AND INDEX MAP FOR FIRM PANEL LAYOUT THE INFORMATION DEPICTED ON THIS MAP AND SUPPORTING DOCUMENTATION ARE ALSO AVAILABLE IN DIGITAL FORMAT AT



————— Coastal Transect Baseline

- Profile Baseline

**Limit of Study** 

OTHER

**FEATURES** 

- Hydrographic Feature

Jurisdiction Boundary

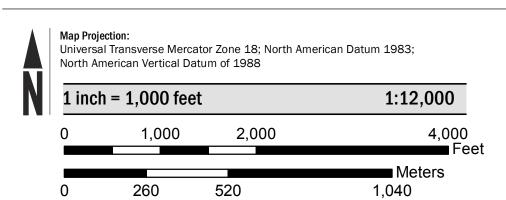
\*\*\*\* Base Flood Elevation Line (BFE)

For information and questions about this Flood Insurance Rate Map (FIRM), available products associated with this FIRM, including historic versions, the current map date for each FIRM panel, how to order products, or the National Flood Insurance Program (NFIP) in general, please call the FEMA Mapping and Insurance eXchange at 1-877-FEMA-MAP (1-877-336-2627) or visit the FEMA Flood Map Service Center website at https://msc.fema.gov. Available products may include previously issued Letters of Map Change, a Flood Insurance Study Report, and/or digital versions of this map. Many of these products can be ordered or obtained directly from the website.

Communities annexing land on adjacent FIRM panels must obtain a current copy of the adjacent panel as well as the current FIRM Index. These may be ordered directly from the Flood Map Service Center at the number listed

For community and countywide map dates refer to the Flood Insurance Study Report for this jurisdiction. To determine if flood insurance is available in this community, contact your Insurance agent or call the National Flood Insurance Program at 1-800-638-6620.

Basemap information shown on this FIRM was provided by New York State Office of Information Technology Services. photogrametrically compiled at a scale of 1:24,000 from aerial photography dated 2015.



## PANEL LOCATOR



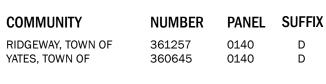
## NATIONAL FLOOD INSURANCE PROGRAM FLOOD INSURANCE RATE MAP

ORLEANS COUNTY, NEW YORK All Jurisdictions

PANEL 140 of 365



Panel Contains:



**PRELIMINARY** JULY 17 2023

> **VERSION NUMBER** 2.5.3.6 **MAP NUMBER** 36073C0140D **EFFECTIVE DATE**