

43° 0'0.03" N, 77° 3'45.01" W

77°4'0"W

42° 58'7.53" N, 77° 5'37.51" W

77°4'0"W

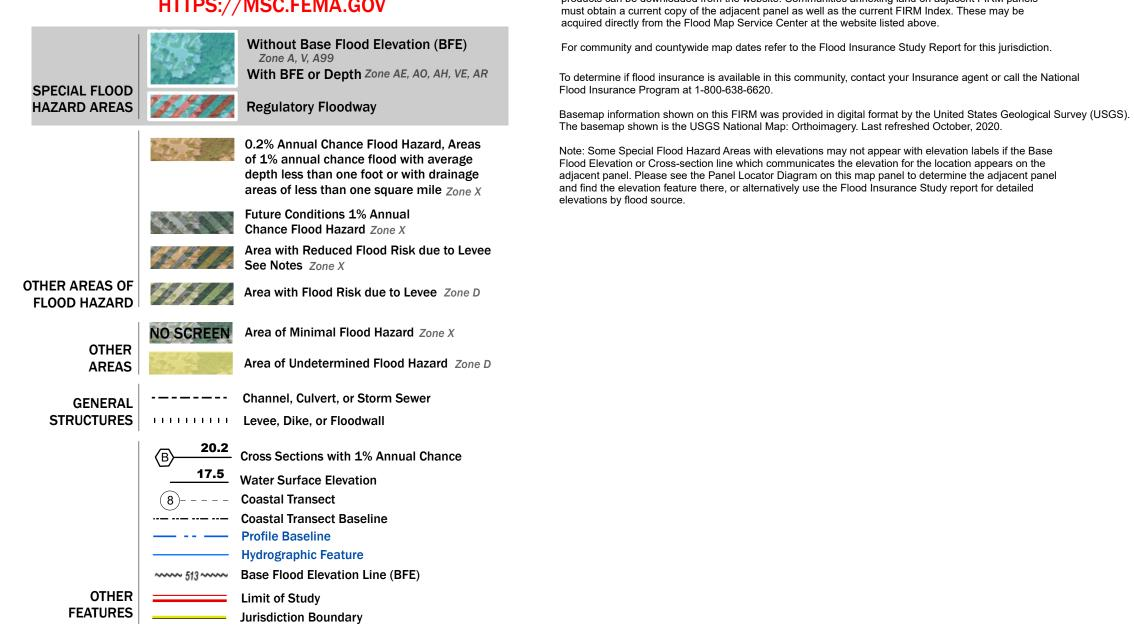
FLOOD HAZARD INFORMATION

NOTES TO USERS


For information and questions about this Flood Insurance Rate Map (FIRM), available effective flood hazard

information for your community, or the National Flood Insurance Program (NFIP) in general, please call the FEMA Mapping and Insurance Information eXchange at 1-877-FEMA-MAP (1-877-336-2627) or visit the FEMA Flood Map Service Center website at https://msc.fema.gov. Available products may include previously issued Letters of Map Change, a Flood Insurance Study Report, and/or digital versions of this map. Many of these products can be downloaded from the website. Communities annexing land on adjacent FIRM panels

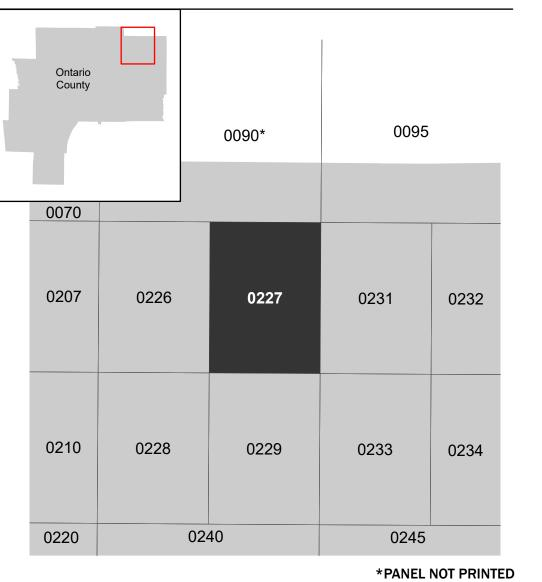
SEE FIS REPORT FOR DETAILED LEGEND AND INDEX MAP FOR FIRM PANEL LAYOUT THE INFORMATION DEPICTED ON THIS MAP AND SUPPORTING DOCUMENTATION ARE ALSO AVAILABLE IN DIGITAL FORMAT AT HTTPS://MSC.FEMA.GOV

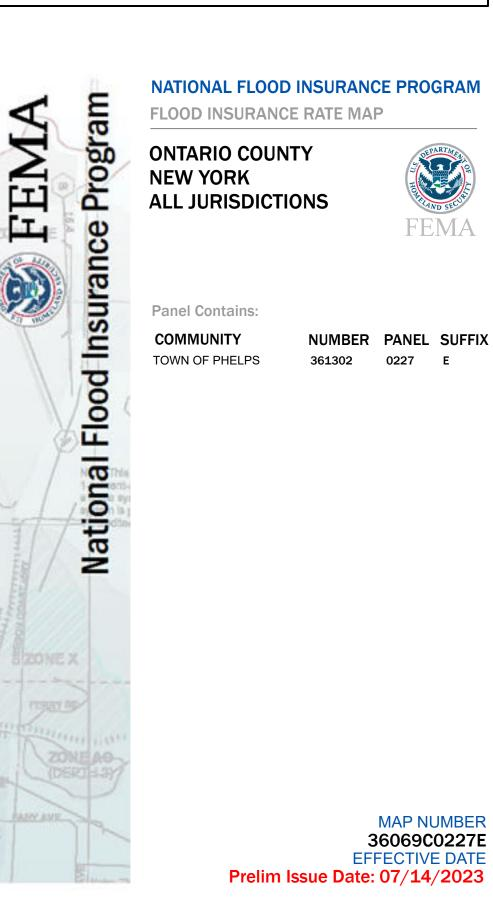


SCALE



PANEL LOCATOR





0227 E

MAP NUMBER 36069C0227E