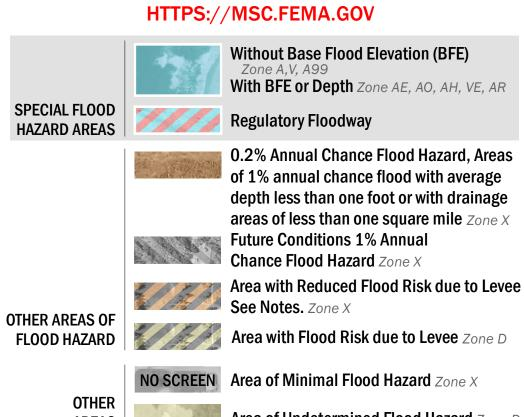


## FLOOD HAZARD INFORMATION

SEE FIS REPORT FOR DETAILED LEGEND AND INDEX MAP FOR FIRM PANEL LAYOUT THE INFORMATION DEPICTED ON THIS MAP AND SUPPORTING DOCUMENTATION ARE ALSO AVAILABLE IN DIGITAL FORMAT AT



**Area of Undetermined Flood Hazard** *Zone D* **AREAS** ----- Channel, Culvert, or Storm Sewer **GENERAL** STRUCTURES Levee, Dike, or Floodwall 18.2 Cross Sections with 1% Annual Chance 17.5 Water Surface Elevation 8 ---- Coastal Transect —--- Coastal Transect Baseline —- Profile Baseline - Hydrographic Feature **Base Flood Elevation Line (BFE)** Limit of Study OTHER **Jurisdiction Boundary FEATURES** 

## **NOTES TO USERS**

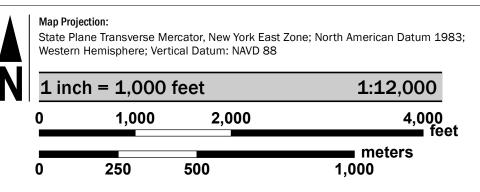
For information and questions about this Flood Insurance Rate Map (FIRM), available products associated with this FIRM, including historic versions, the current map date for each FIRM panel, how to order products, or the National Flood Insurance Program (NFIP) in general, please call the FEMA Map Information eXchange at 1-877-FEMA-MAP (1-877-336-2627) or visit the FEMA Flood Map Service Center website at https://msc.fema.gov. Available products may include previously issued Letters of Map Change, a Flood Insurance Study Report, and/or digital versions of this map. Maps of these products can be applied or obtained directly from the website. digital versions of this map. Many of these products can be ordered or obtained directly from the website.

Communities annexing land on adjacent FIRM panels must obtain a current copy of the adjacent panel as well as the current FIRM Index. These may be ordered directly from the Flood Map Service Center at the number listed

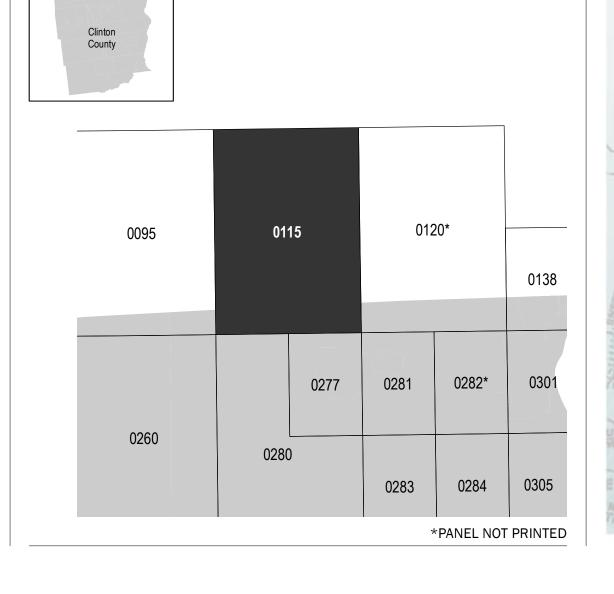
For community and countywide map dates refer to the Flood Insurance Study Report for this jurisdiction. To determine if flood insurance is available in this community, contact your Insurance agent or call the National Flood Insurance Program at 1-800-638-6620.

Base map information shown on this FIRM was derived from the New York State GIS Office, dated 2017, and the United States Department of Agriculture, dated 2015.

## **SCALE**



## **PANEL LOCATOR**



NATIONAL FLOOD INSURANCE PROGRAM FLOOD INSURANCE RATE MAP

**CLINTON COUNTY,** NEW YORK (All Jurisdictions)

PANEL 115 OF 905

**Panel Contains:** COMMUNITY CHAMPLAIN, TOWN OF

National Flood Insurance Program

FEMA

SZONEX

NUMBER PANEL SUFFIX 361311 0115

**PRELIMINARY** 2/27/2020

> **VERSION NUMBER** 2.6.3.0 **MAP NUMBER** 36019C0115E MAP REVISED