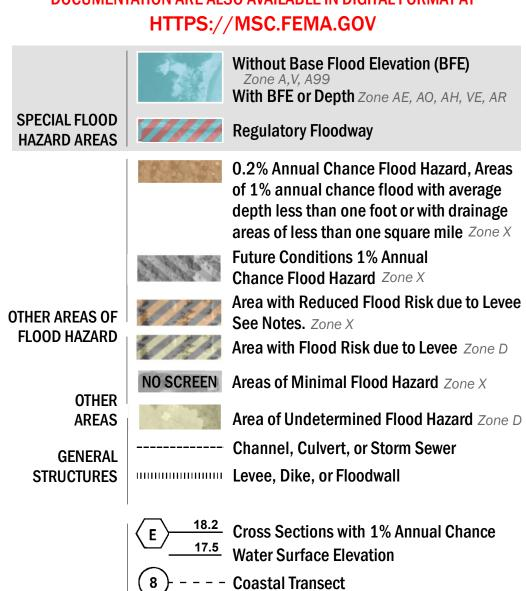


SEE FIS REPORT FOR DETAILED LEGEND AND INDEX MAP FOR FIRM PANEL LAYOUT THE INFORMATION DEPICTED ON THIS MAP AND SUPPORTING DOCUMENTATION ARE ALSO AVAILABLE IN DIGITAL FORMAT AT



**Coastal Transect Baseline** 

Hydrographic Feature

**Jurisdiction Boundary** 

----- 513 ---- Base Flood Elevation Line (BFE)

**Limit of Study** 

--------- Profile Baseline

OTHER

**FEATURES** 

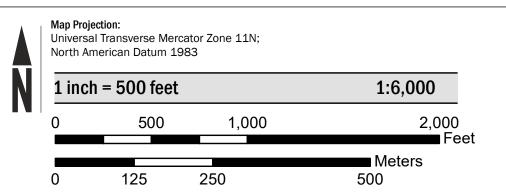
For information and questions about this Flood Insurance Rate Map (FIRM), available products associated with this FIRM, including historic versions, the current map date for each FIRM panel, how to order products, or the National Flood Insurance Program (NFIP) in general, please call the FEMA Map Information eXchange at 1-877-FEMA-MAP (1-877-336-2627) or visit the FEMA Flood Map Service Center website at https://msc.fema.gov. Available products may include previously issued Letters of Map Change, a Flood Insurance Study Report, and/or digital versions of this map. Many of these products can be ordered or obtained directly from the website.

Communities annexing land on adjacent FIRM panels must obtain a current copy of the adjacent panel as well as the current FIRM Index. These may be ordered directly from the Flood Map Service Center at the number listed

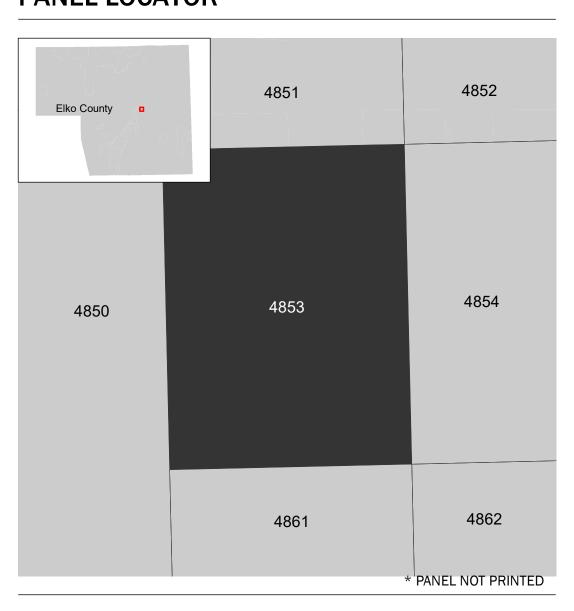
To determine if flood insurance is available in this community, contact your Insurance agent or call the National Flood Insurance Program at 1-800-638-6620.

For community and countywide map dates refer to the Flood Insurance Study Report for this jurisdiction.

Base map information shown on this FIRM was provided in digital format by the United States Department of Agriculture (USDA), Natural Resources Conservation Service (NRCS). This information was derived from digital orthophotography at a 2-meter resolution from photography dated 2019. Base map information shown on this FIRM within city boundaries was provided in digital format by Pictometry International. This information was derived from digital orthophotography at a 4-inch resolution from photography dated 2018.



## **PANEL LOCATOR**



## NATIONAL FLOOD INSURANCE PROGRAM

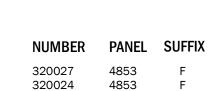
FLOOD INSURANCE RATE MAP **ELKO COUNTY, NEVADA** 





PANEL 4853 OF 8425

COMMUNITY ELKO COUNTY WELLS, CITY OF 320024





**PRELIMINARY** 6/28/2021

> **VERSION NUMBER** 2.5.3.6 **MAP NUMBER** 32007C4853F MAP REVISED