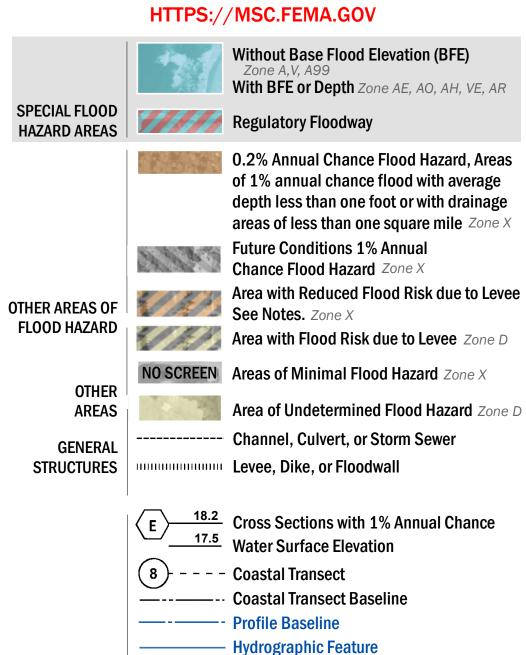


SEE FIS REPORT FOR DETAILED LEGEND AND INDEX MAP FOR FIRM PANEL LAYOUT THE INFORMATION DEPICTED ON THIS MAP AND SUPPORTING **DOCUMENTATION ARE ALSO AVAILABLE IN DIGITAL FORMAT AT** 



----- 513 ---- Base Flood Elevation Line (BFE)

**Jurisdiction Boundary** 

**Limit of Study** 

OTHER

**FEATURES** 

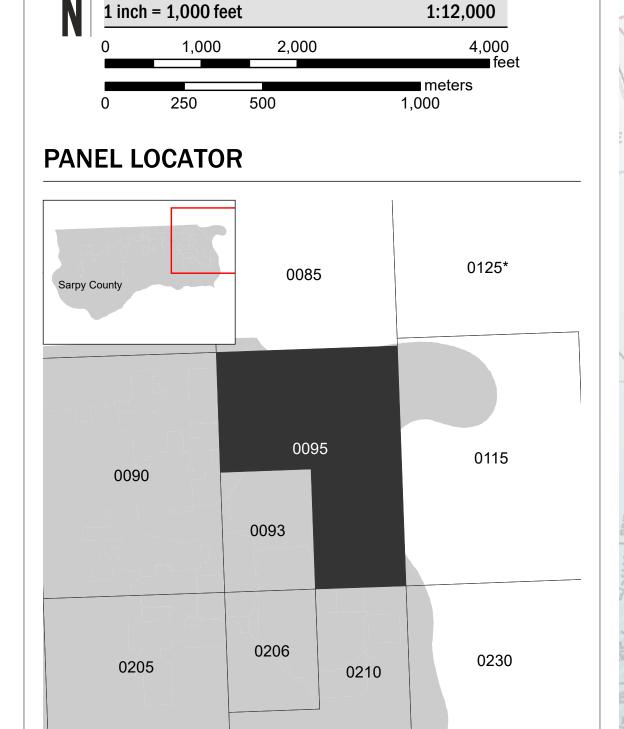
For information and questions about this Flood Insurance Rate Map (FIRM), available products associated with this FIRM, including historic versions, the current map date for each FIRM panel, how to order products, or the National Flood Insurance Program (NFIP) in general, please call the FEMA Map Information eXchange at 1-877-FEMA-MAP (1-877-336-2627) or visit the FEMA Flood Map Service Center website at https://msc.fema.gov. Available products may include previously issued Letters of Map Change, a Flood Insurance Study Report, and/or digital versions of this map. Many of these products can be ordered or obtained directly from the website.

Communities annexing land on adjacent FIRM panels must obtain a current copy of the adjacent panel as well as the current FIRM Index. These may be ordered directly from the Flood Map Service Center at the number listed

For community and countywide map dates refer to the Flood Insurance Study Report for this jurisdiction. To determine if flood insurance is available in this community, contact your Insurance agent or call the National

Flood Insurance Program at 1-800-638-6620.

Base map information shown on this FIRM was provided in digital format by the Nebraska Department of Natural Resources. This information was derived from digital orthophotography at a 1-meter resolution from photography




\* PANEL NOT PRINTED

NAD 1983 UTM Zone 14N;

Western Hemisphere; Vertical Datum: NAVD 88

## NATIONAL FLOOD INSURANCE PROGRAM FLOOD INSURANCE RATE MAP SARPY COUNTY, NEBRASKA

PANEL 95 OF 255



Panel Contains: COMMUNITY

National Flood Insurance Program

**NUMBER** PANEL SUFFIX BELLEVUE, CITY OF 310191 0095 SARPY COUNTY 310190 0095

> **PRELIMINARY** 2/17/2021

> > **VERSION NUMBER** 2.5.3.6 **MAP NUMBER** 31153C0095H

> > > MAP REVISED