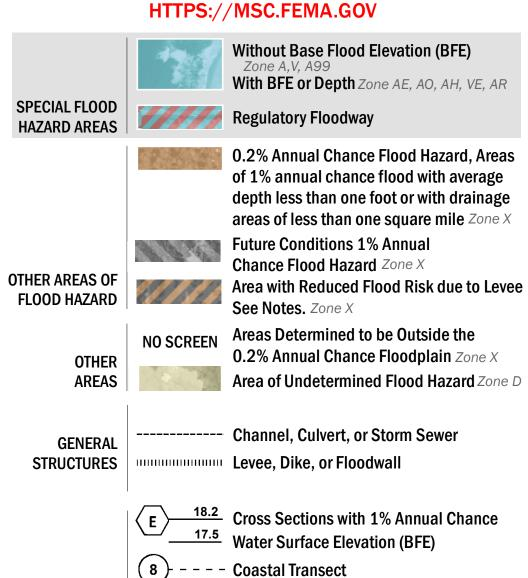


FLOOD HAZARD INFORMATION

SEE FIS REPORT FOR ZONE DESCRIPTIONS AND INDEX MAP THE INFORMATION DEPICTED ON THIS MAP AND SUPPORTING **DOCUMENTATION ARE ALSO AVAILABLE IN DIGITAL FORMAT AT**



Coastal Transect Baseline

Hydrographic Feature

Jurisdiction Boundary

----- 513 ---- Base Flood Elevation Line (BFE)

Limit of Study

OTHER

FEATURES

— - Profile Baseline


NOTES TO USERS

Flood Insurance Program at 1-800-638-6620.

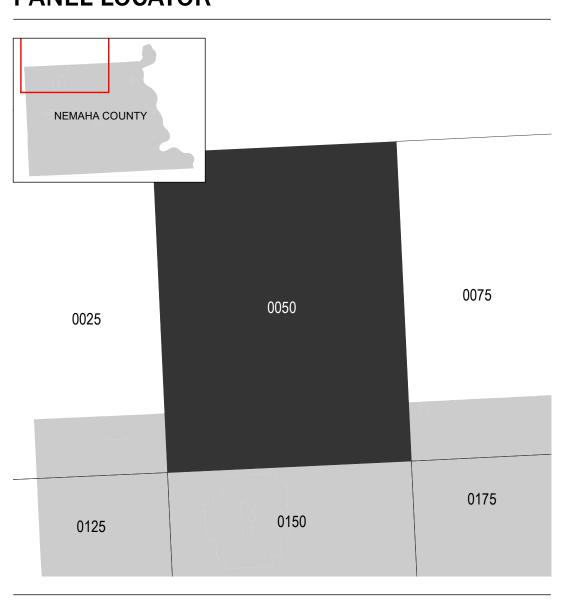
For information and questions about this map, available products associated with this FIRM including historic versions of this FIRM, how to order products or the National Flood Insurance Program in general, please call the FEMA Map Information eXchange at 1-877-FEMA-MAP (1-877-336-2627) or visit the FEMA Map Service Center website at https://msc.fema.gov. Available products may include previously issued Letters of Map Change, a Flood Insurance Study Report, and/or digital versions of this map. Many of these products can be ordered or obtained directly from the website. Users may determine the current map date for each FIRM panel by visiting the FEMA Map Service Center website or by calling the FEMA Map Information eXchange. Communities annexing land on adjacent FIRM panels must obtain a current copy of the adjacent panel as well as the current FIRM Index. These may be ordered directly from the Map Service Center at the number listed above. For community and countywide map dates refer to the Flood Insurance Study report for this jurisdiction. To determine if flood insurance is available in the community, contact your Insurance agent or call the National

Base map information shown on this FIRM was provided in digital format by the USDA's Farm Service Agency (FSA). This information was derived from digital orthophotography dated 2016.

SCALE



PANEL LOCATOR



FEMA Flood Insurance Program National SZONEX

NATIONAL FLOOD INSURANCE PROGRAM FLOOD INSURANCE RATE MAP

NEMAHA COUNTY, NEBRASKA and Incorporated Areas PANEL 50 OF 325

Panel Contains: COMMUNITY NUMBER PANEL SUFFIX NEMAHA COUNTY 0050

310460

PRELIMINARY 8/2/2019

> **VERSION NUMBER** 2.4.3.5 **MAP NUMBER**

31127C0050C

EFFECTIVE DATE