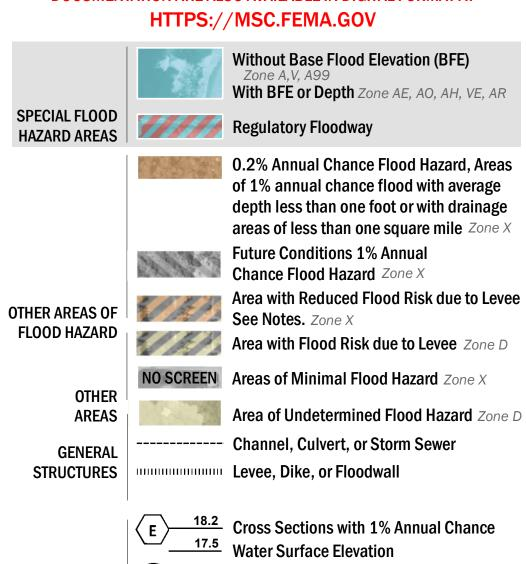


SEE FIS REPORT FOR DETAILED LEGEND AND INDEX MAP FOR FIRM PANEL LAYOUT THE INFORMATION DEPICTED ON THIS MAP AND SUPPORTING DOCUMENTATION ARE ALSO AVAILABLE IN DIGITAL FORMAT AT



Coastal Transect

— - Profile Baseline

Coastal Transect Baseline

Hydrographic Feature

Jurisdiction Boundary

----- 513 ---- Base Flood Elevation Line (BFE)

Limit of Study

OTHER

FEATURES

For information and questions about this Flood Insurance Rate Map (FIRM), available products associated with this FIRM, including historic versions, the current map date for each FIRM panel, how to order products, or the National Flood Insurance Program (NFIP) in general, please call the FEMA Map Information eXchange at 1-877-FEMA-MAP (1-877-336-2627) or visit the FEMA Flood Map Service Center website at https://msc.fema.gov. Available products may include previously issued Letters of Map Change, a Flood Insurance Study Report, and/or digital versions of this map.

Many of these products can be ordered or obtained directly from the website.

Communities annexing land on adjacent FIRM panels must obtain a current copy of the adjacent panel as well as the current FIRM Index. These may be ordered directly from the Flood Map Service Center at the number listed


For community and countywide map dates refer to the Flood Insurance Study Report for this jurisdiction.

To determine if flood insurance is available in this community, contact your Insurance agent or call the National

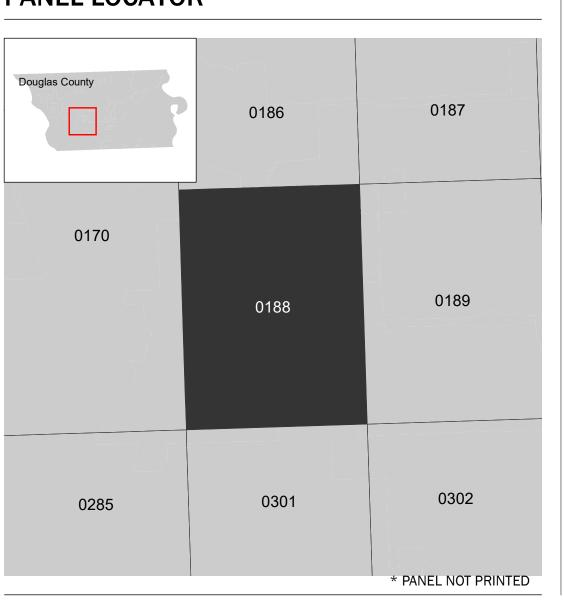
Flood Insurance Program at 1-800-638-6620.

Base map information shown on this FIRM was provided in digital format by the Nebraska Department of Natural Resources. This information was derived from digital orthophotography at a 1-meter resolution from

photography dated 2014.




PANEL LOCATOR



National Flood Insurance Program

NATIONAL FLOOD INSURANCE PROGRAM FLOOD INSURANCE RATE MAP

DOUGLAS COUNTY, NEBRASKA And Incorporated Areas



Panel Contains:

COMMUNITYNUMBERPANELSUFFIXOMAHA, CITY OF3152740188K

PRELIMINARY 2/17/2021

VERSION NUMBER
2.5.3.6

MAP NUMBER
31055C0188K

MAP REVISED