

46° 39'22.52" N, 113° 11'15.05" W

National Flood Insurance Program

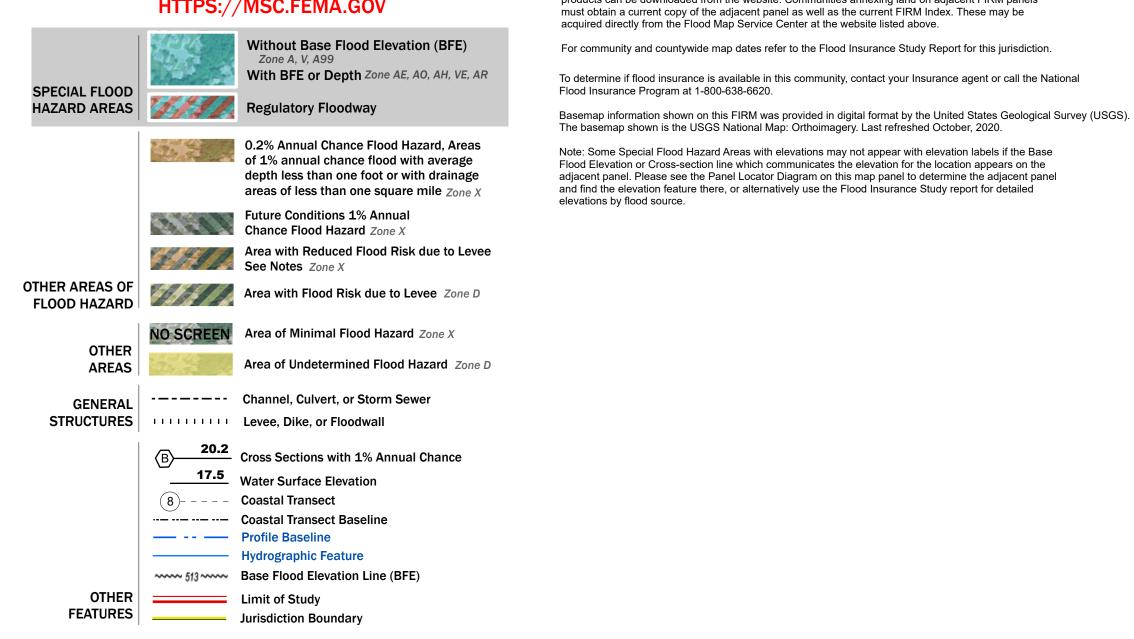
FEMA

NOTES TO USERS

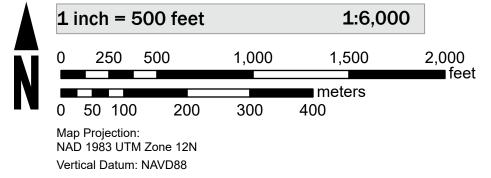
For information and questions about this Flood Insurance Rate Map (FIRM), available effective flood hazard

information for your community, or the National Flood Insurance Program (NFIP) in general, please call the FEMA Mapping and Insurance Information eXchange at 1-877-FEMA-MAP (1-877-336-2627) or visit the FEMA Flood Map Service Center website at https://msc.fema.gov. Available products may include previously issued Letters of Map Change, a Flood Insurance Study Report, and/or digital versions of this map. Many of these products can be downloaded from the website. Communities annexing land on adjacent FIRM panels

SEE FIS REPORT FOR DETAILED LEGEND AND INDEX MAP FOR FIRM PANEL LAYOUT THE INFORMATION DEPICTED ON THIS MAP AND SUPPORTING DOCUMENTATION ARE ALSO AVAILABLE IN DIGITAL FORMAT AT HTTPS://MSC.FEMA.GOV

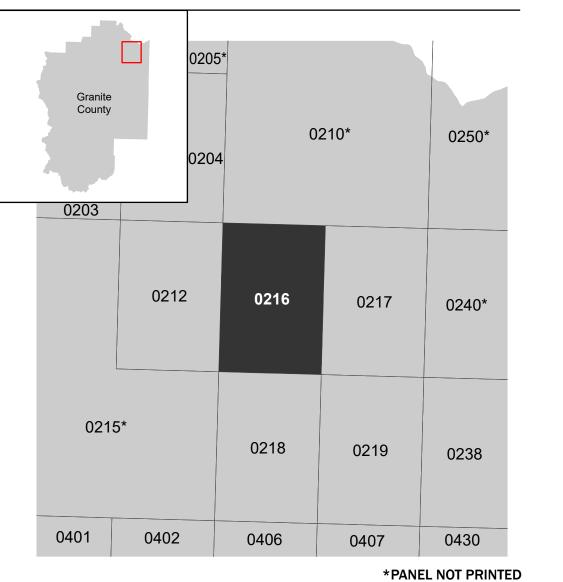


SCALE



113°10'0"W

PANEL LOCATOR



FLOOD INSURANCE RATE MAP **GRANITE COUNTY** MONTANA AND INCORPORATED AREAS

NATIONAL FLOOD INSURANCE PROGRAM



Panel Contains:

COMMUNITY GRANITE COUNTY UNINCORPORATED AREAS

NUMBER PANEL SUFFIX 300141 0216 D

MAP NUMBER 30039C0216D EFFECTIVE DATE Prelim Issue Date: 05/24/2023