

113°40'0"W

46° 45'0.02" N,

113°42'0"W

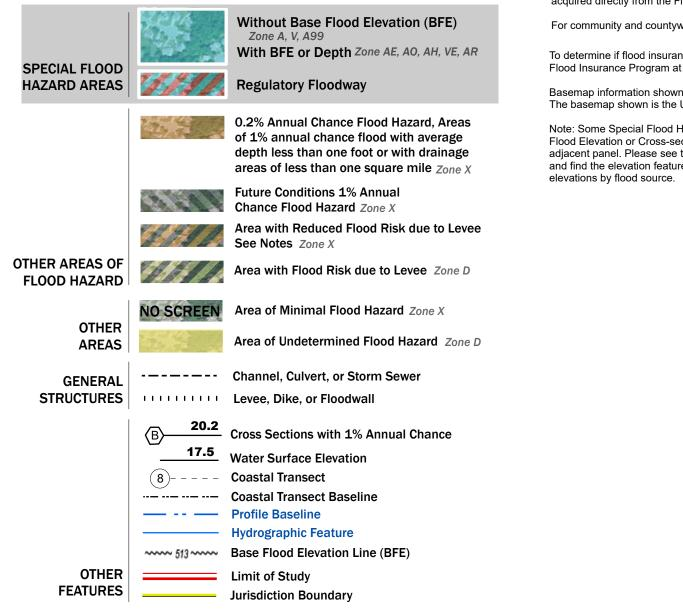
113° 37'30.05" W

#### 113°42'0"W **FLOOD HAZARD INFORMATION**

## **NOTES TO USERS**

#### SEE FIS REPORT FOR DETAILED LEGEND AND INDEX MAP FOR FIRM PANEL LAYOUT THE INFORMATION DEPICTED ON THIS MAP AND SUPPORTING DOCUMENTATION ARE ALSO AVAILABLE IN DIGITAL FORMAT AT HTTPS://MSC.FEMA.GOV

46° 41'15.02" N, 113° 41'15.05" W



## For information and questions about this Flood Insurance Rate Map (FIRM), available effective flood hazard information for your community, or the National Flood Insurance Program (NFIP) in general, please call the FEMA Mapping and Insurance Information eXchange at 1-877-FEMA-MAP (1-877-336-2627) or visit the FEMA Flood Map Service Center website at https://msc.fema.gov. Available products may include previously issued Letters of Map Change, a Flood Insurance Study Report, and/or digital versions of this map. Many of these products can be downloaded from the website. Communities annexing land on adjacent FIRM panels must obtain a current copy of the adjacent panel as well as the current FIRM Index. These may be acquired directly from the Flood Map Service Center at the website listed above.

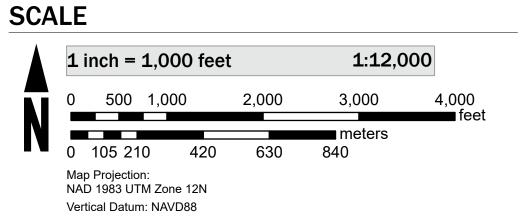
113°40'0"W

For community and countywide map dates refer to the Flood Insurance Study Report for this jurisdiction.

To determine if flood insurance is available in this community, contact your Insurance agent or call the National Flood Insurance Program at 1-800-638-6620.

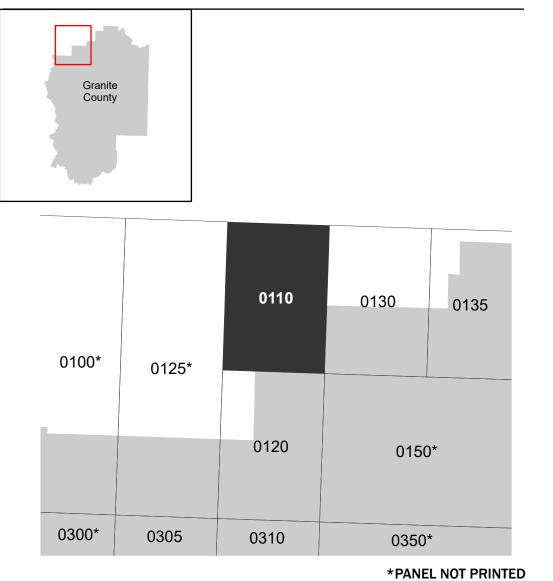
Basemap information shown on this FIRM was provided in digital format by the United States Geological Survey (USGS). The basemap shown is the USGS National Map: Orthoimagery. Last refreshed October, 2020.

Note: Some Special Flood Hazard Areas with elevations may not appear with elevation labels if the Base Flood Elevation or Cross-section line which communicates the elevation for the location appears on the adjacent panel. Please see the Panel Locator Diagram on this map panel to determine the adjacent panel and find the elevation feature there, or alternatively use the Flood Insurance Study report for detailed



113°38'0"W

## PANEL LOCATOR



# NATIONAL FLOOD INSURANCE PROGRAM FLOOD INSURANCE RATE MAP

**GRANITE COUNTY** MONTANA AND INCORPORATED AREAS



#### **Panel Contains:**

National Flood Insurance Program

**FEMA** 

COMMUNITY GRANITE COUNTY UNINCORPORATED AREAS

NUMBER PANEL SUFFIX 300141 0110 D

> MAP NUMBER 30039C0110D **EFFECTIVE DATE**

Prelim Issue Date: 05/24/2023