

37° 7'30.02" N, 93° 7'30.02" W

37° 5'37.49" N, 93° 7'30.02" W

NATIONAL FLOOD INSURANCE PROGRAM

FLOOD INSURANCE RATE MAP

37° 5'37.49" N, 93° 9'22.55" W

FLOOD HAZARD INFORMATION

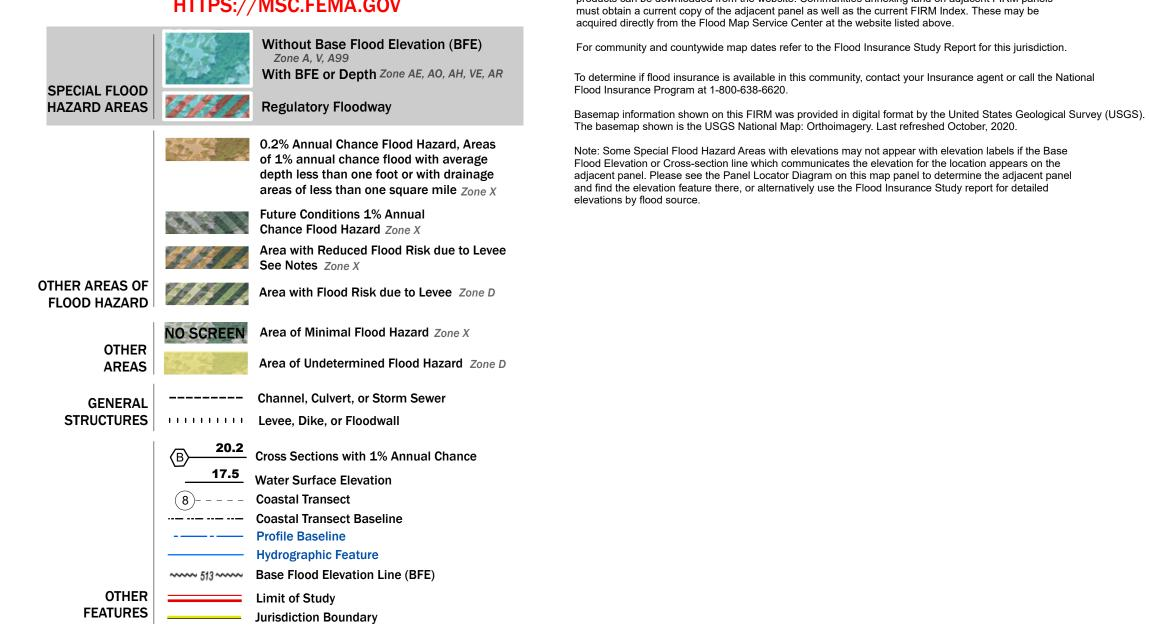
NOTES TO USERS

For information and questions about this Flood Insurance Rate Map (FIRM), available effective flood hazard


Mapping and Insurance eXchange at 1-877-FEMA-MAP (1-877-336-2627) or visit the FEMA Flood Map Service Center website at https://msc.fema.gov. Available products may include previously issued Letters of Map Change, a Flood Insurance Study Report, and/or digital versions of this map. Many of these products can be downloaded from the website. Communities annexing land on adjacent FIRM panels

information for your community, or the National Flood Insurance Program (NFIP) in general, please call the FEMA

SEE FIS REPORT FOR DETAILED LEGEND AND INDEX MAP FOR FIRM PANEL LAYOUT THE INFORMATION DEPICTED ON THIS MAP AND SUPPORTING DOCUMENTATION ARE ALSO AVAILABLE IN DIGITAL FORMAT AT HTTPS://MSC.FEMA.GOV



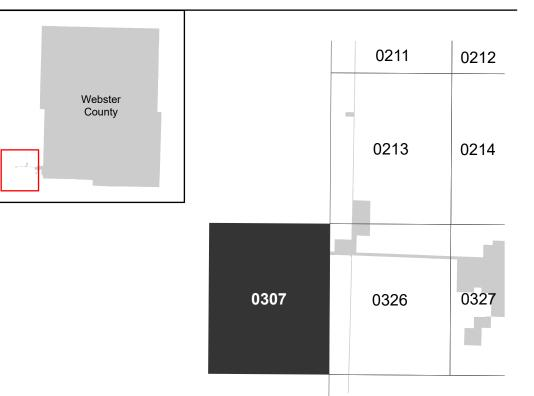
SCALE



93°8'0"W

0330

PANEL LOCATOR



WEBSTER COUNTY MISSOURI AND INCORPORATED AREAS



Panel Contains:

FEMA

COMMUNITY CITY OF ROGERSVILLE

NUMBER PANEL SUFFIX 0307 C 290658

> MAP NUMBER 29225C0307C EFFECTIVE DATE

