

92°54'0"W

LIMIT OF STUDY

92°56'0"W

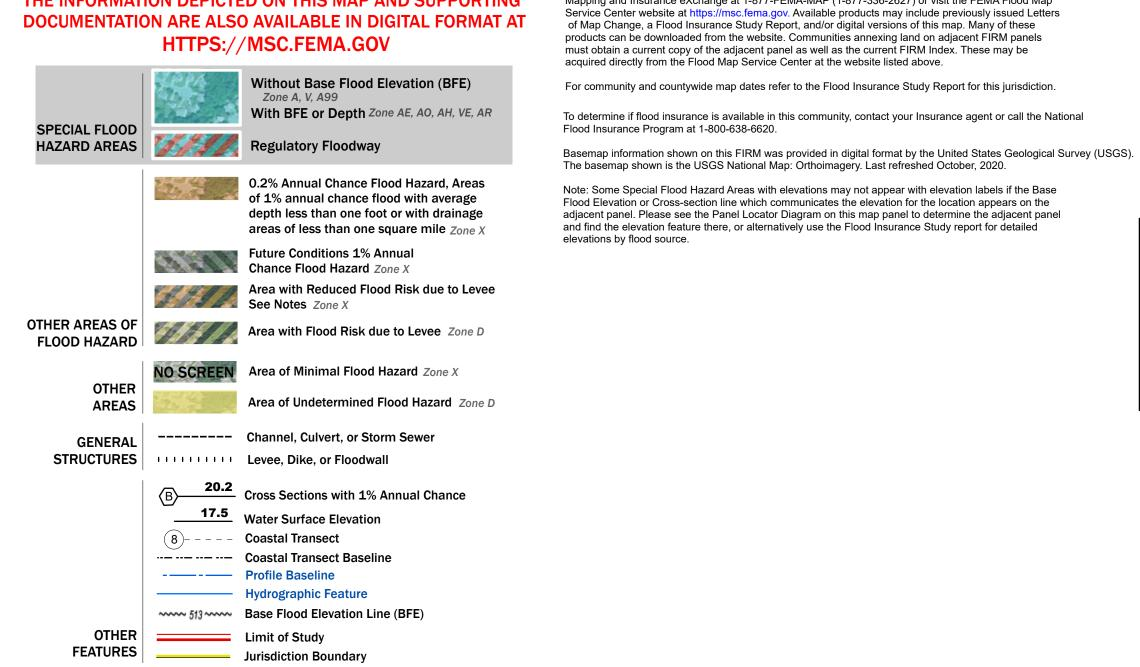
92°52'0"W

92°56'0"W **FLOOD HAZARD INFORMATION**


NOTES TO USERS

Mapping and Insurance eXchange at 1-877-FEMA-MAP (1-877-336-2627) or visit the FEMA Flood Map

SEE FIS REPORT FOR DETAILED LEGEND AND INDEX MAP FOR FIRM PANEL LAYOUT THE INFORMATION DEPICTED ON THIS MAP AND SUPPORTING DOCUMENTATION ARE ALSO AVAILABLE IN DIGITAL FORMAT AT HTTPS://MSC.FEMA.GOV

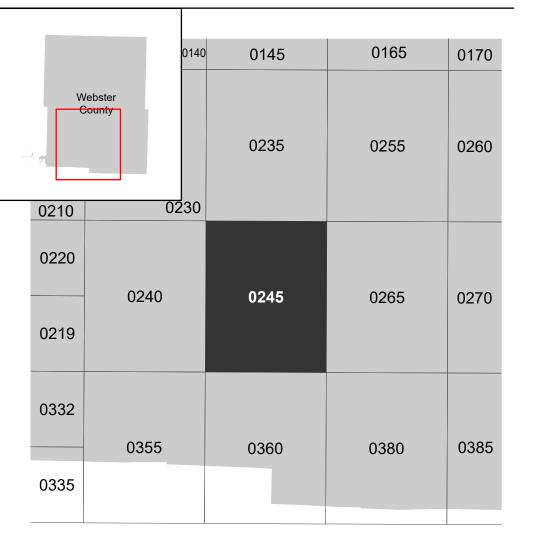


SCALE For information and questions about this Flood Insurance Rate Map (FIRM), available effective flood hazard information for your community, or the National Flood Insurance Program (NFIP) in general, please call the FEMA



PANEL LOCATOR

92°54'0"W



FEM	ood Insurance Progra				
		WEBSTER COUNTY MISSOURI AND INCORPORATED AREAS		FEMA	
NUME	ISU	Panel Contains:			
1	d In	COMMUNITY VILLAGE OF DIGGINS	NUMBER 290932	PANEL 0245	SUFFIX c
1	8	WEBSTER COUNTY UNINCORPORATED	290848	0245	С
à	Ē	AREAS CITY OF FORDLAND	290780	0245	с
REAL BRANCH					
ALTH AVE	K			MAP NI	JMBER
				9225C	
	Elun	Prelim I	ssue Date:	09/30	/2024