

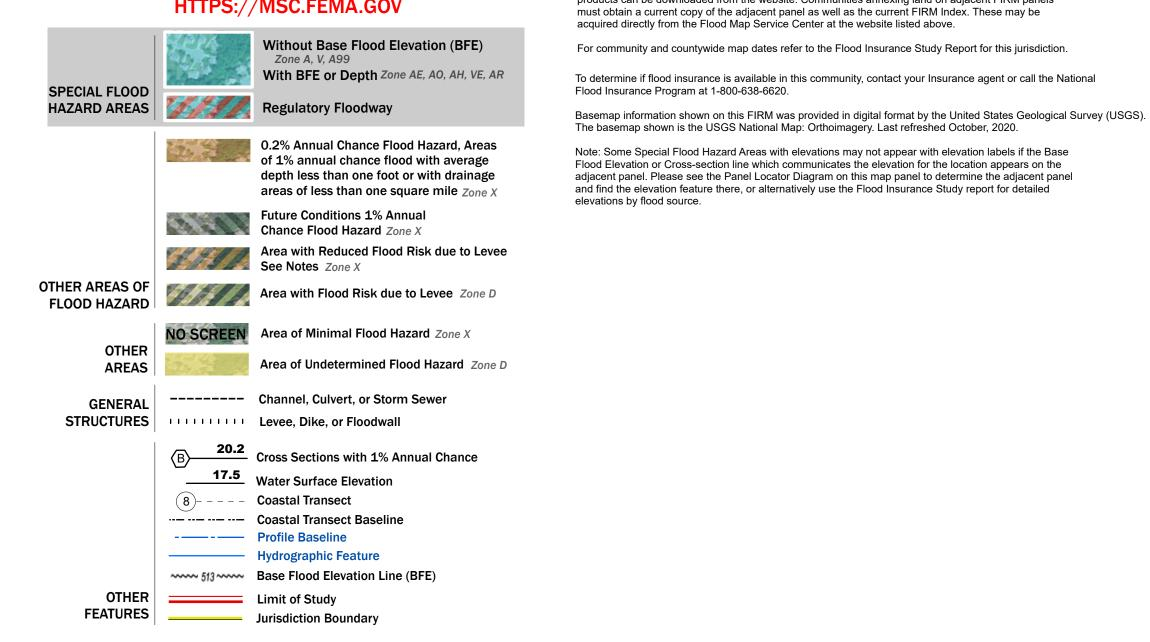
93°6'0"W

37° 11'15.02" N, 93° 7'30.03" W

FLOOD HAZARD INFORMATION

NOTES TO USERS

SEE FIS REPORT FOR DETAILED LEGEND AND INDEX MAP FOR FIRM PANEL LAYOUT THE INFORMATION DEPICTED ON THIS MAP AND SUPPORTING DOCUMENTATION ARE ALSO AVAILABLE IN DIGITAL FORMAT AT HTTPS://MSC.FEMA.GOV




SCALE

93°6'0"W

For information and questions about this Flood Insurance Rate Map (FIRM), available effective flood hazard

Mapping and Insurance eXchange at 1-877-FEMA-MAP (1-877-336-2627) or visit the FEMA Flood Map Service Center website at https://msc.fema.gov. Available products may include previously issued Letters of Map Change, a Flood Insurance Study Report, and/or digital versions of this map. Many of these products can be downloaded from the website. Communities annexing land on adjacent FIRM panels

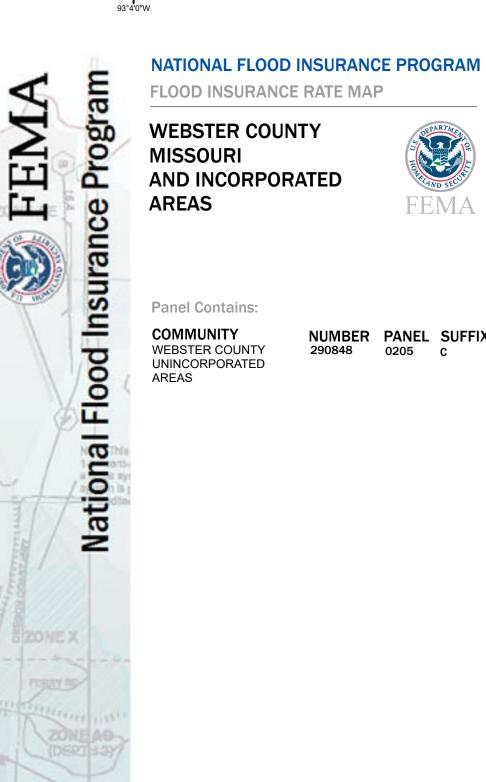
information for your community, or the National Flood Insurance Program (NFIP) in general, please call the FEMA



PANEL LOCATOR

	0105	0110	0130
Webster County	0115	0120	0140

	0205		0210		0230	
	0211	0212	0220		0240	
	0213	0214	0218	0219	0240	
0307	0326	0327	0331	0332	0355	



MAP NUMBER 29225C0205C EFFECTIVE DATE Prelim Issue Date: 09/30/2024

NUMBER PANEL SUFFIX 290848 0205 C