

92°56'0"W

Starvey Creek Tributary 1

37° 26'14.89" N, 92° 56'15.12" W

West Fork Niangua River

92° 52'30.02" W

## **FLOOD HAZARD INFORMATION**

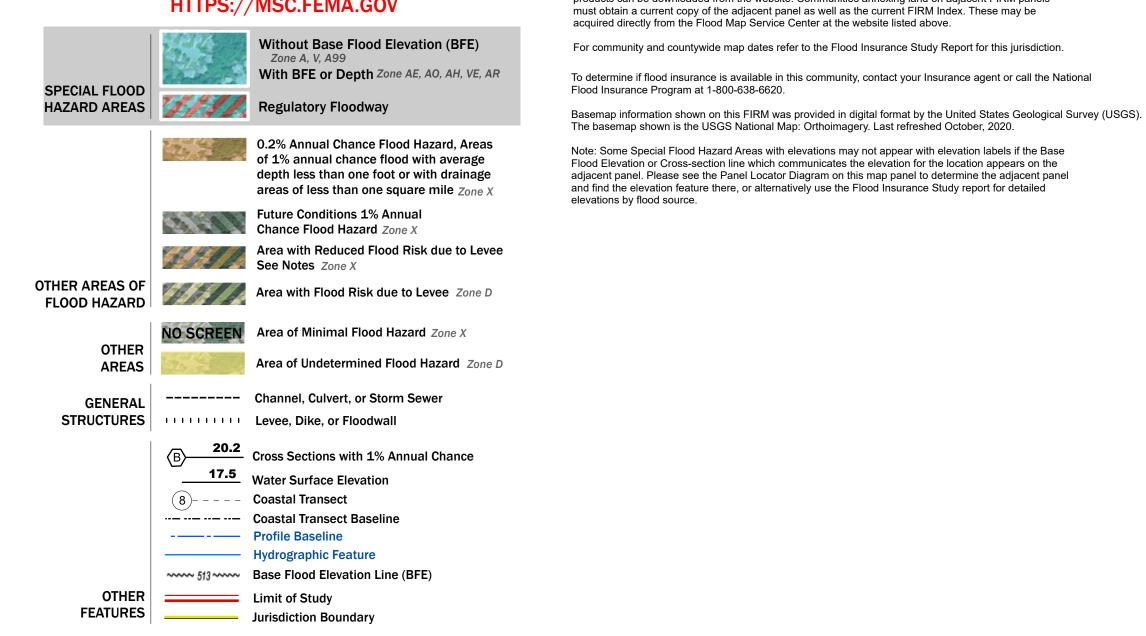
### **NOTES TO USERS**

For information and questions about this Flood Insurance Rate Map (FIRM), available effective flood hazard

Mapping and Insurance eXchange at 1-877-FEMA-MAP (1-877-336-2627) or visit the FEMA Flood Map Service Center website at https://msc.fema.gov. Available products may include previously issued Letters of Map Change, a Flood Insurance Study Report, and/or digital versions of this map. Many of these products can be downloaded from the website. Communities annexing land on adjacent FIRM panels

information for your community, or the National Flood Insurance Program (NFIP) in general, please call the FEMA

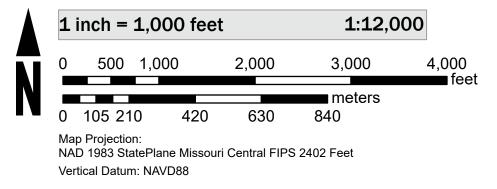
SEE FIS REPORT FOR DETAILED LEGEND AND INDEX MAP FOR FIRM PANEL LAYOUT THE INFORMATION DEPICTED ON THIS MAP AND SUPPORTING DOCUMENTATION ARE ALSO AVAILABLE IN DIGITAL FORMAT AT HTTPS://MSC.FEMA.GOV



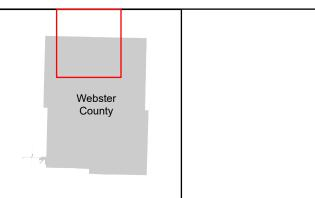
92°56'0"W

# SCALE

92°54'0"W



#### PANEL LOCATOR



0010	0030	0035	0055	0060
0020	0040	0045	0065	0070
0110	0130	0135	0155	0160

# NATIONAL FLOOD INSURANCE PROGRAM National Flood Insurance Program FLOOD INSURANCE RATE MAP WEBSTER COUNTY MISSOURI AND INCORPORATED AREAS **Panel Contains:** COMMUNITY WEBSTER COUNTY UNINCORPORATED AREAS

S FEMA

BIZONE X

92°52'0"W

NUMBER PANEL SUFFIX 290848 0035 C

