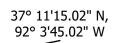




37° 11'15.02" N,

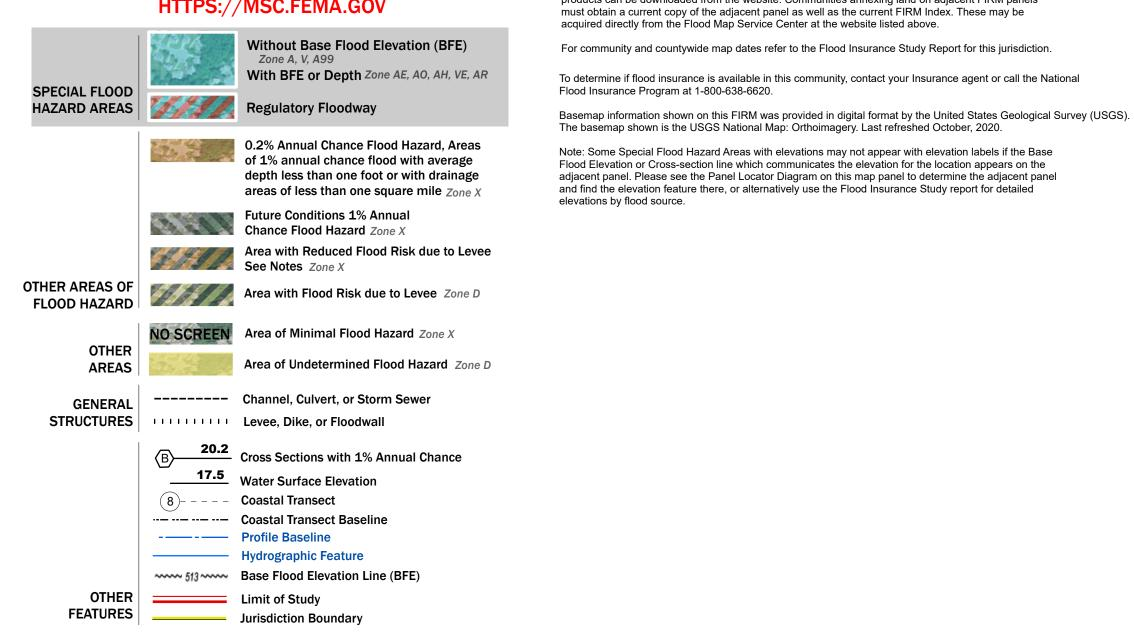


92°4'0"W

#### 92°8'0"W FLOOD HAZARD INFORMATION

## **NOTES TO USERS**

SEE FIS REPORT FOR DETAILED LEGEND AND INDEX MAP FOR FIRM PANEL LAYOUT THE INFORMATION DEPICTED ON THIS MAP AND SUPPORTING DOCUMENTATION ARE ALSO AVAILABLE IN DIGITAL FORMAT AT HTTPS://MSC.FEMA.GOV




### SCALE

92°6'0"W

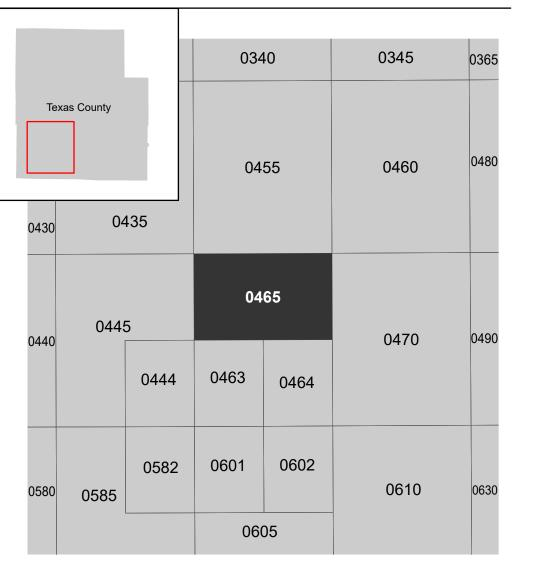
For information and questions about this Flood Insurance Rate Map (FIRM), available effective flood hazard

Mapping and Insurance eXchange at 1-877-FEMA-MAP (1-877-336-2627) or visit the FEMA Flood Map Service Center website at https://msc.fema.gov. Available products may include previously issued Letters of Map Change, a Flood Insurance Study Report, and/or digital versions of this map. Many of these products can be downloaded from the website. Communities annexing land on adjacent FIRM panels

information for your community, or the National Flood Insurance Program (NFIP) in general, please call the FEMA



#### PANEL LOCATOR



# NATIONAL FLOOD INSURANCE PROGRAM National Flood Insurance Program S FEMA FLOOD INSURANCE RATE MAP **TEXAS COUNTY** MISSOURI AND INCORPORATED AREAS Panel Contains: COMMUNITY TEXAS COUNTY UNINCORPORATED AREAS

-

92°4'0"W

NUMBER PANEL SUFFIX 290840 0465 D

MAP NUMBER 29215C0465D EFFECTIVE DATE Prelim Issue Date: 09/12/2024