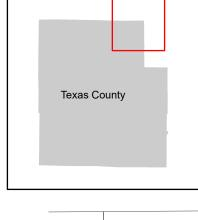
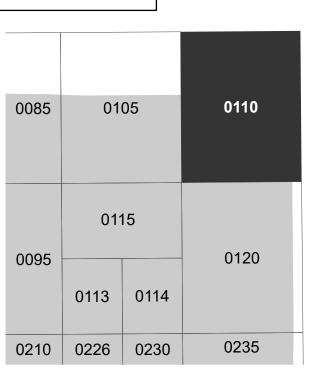


Note: Some Special Flood Hazard Areas with elevations may not appear with elevation labels if the Base Flood Elevation or Cross-section line which communicates the elevation for the location appears on the adjacent panel. Please see the Panel Locator Diagram on this map panel to determine the adjacent panel and find the elevation feature there, or alternatively use the Flood Insurance Study report for detailed elevations by flood source.

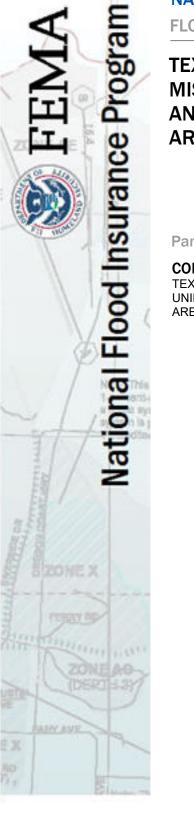
PANEL LOCATOR





Panel Contains:
COMMUNITY

COMMUNITY TEXAS COUNTY UNINCORPORATED AREAS NUMBER 290840 PANEL SUFFIX D



MAP NUMBER
29215C0110D
EFFECTIVE DATE
Prelim Issue Date: 09/12/2024