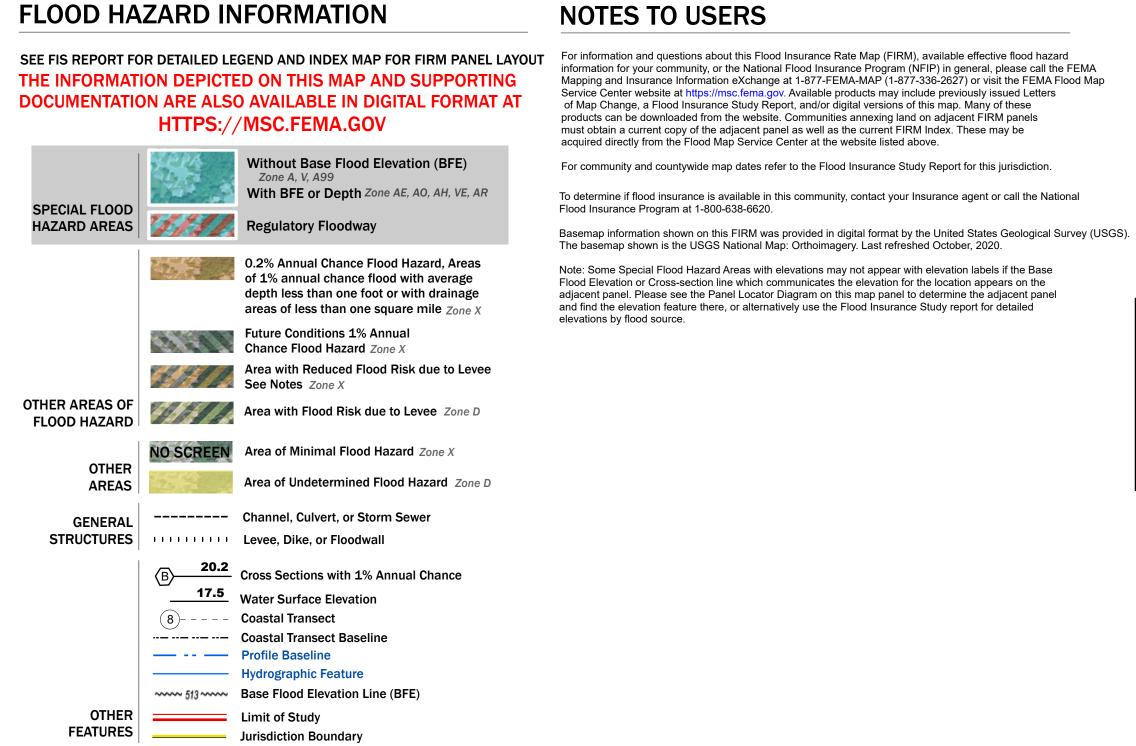


91°14'0"W




NOTES TO USERS

For information and questions about this Flood Insurance Rate Map (FIRM), available effective flood hazard For information and questions about this Flood Insurance Rate Map (FIRM), available effective flood nazard information for your community, or the National Flood Insurance Program (NFIP) in general, please call the FEMA Mapping and Insurance Information eXchange at 1-877-FEMA-MAP (1-877-336-2627) or visit the FEMA Flood Map Service Center website at https://msc.fema.gov. Available products may include previously issued Letters of Map Change, a Flood Insurance Study Report, and/or digital versions of this map. Many of these products can be downloaded from the website. Communities annexing land on adjacent FIRM panels must obtain a current copy of the adjacent panel as well as the current FIRM Index. These may be acquired directly from the Flood Map Service Center at the website listed above.

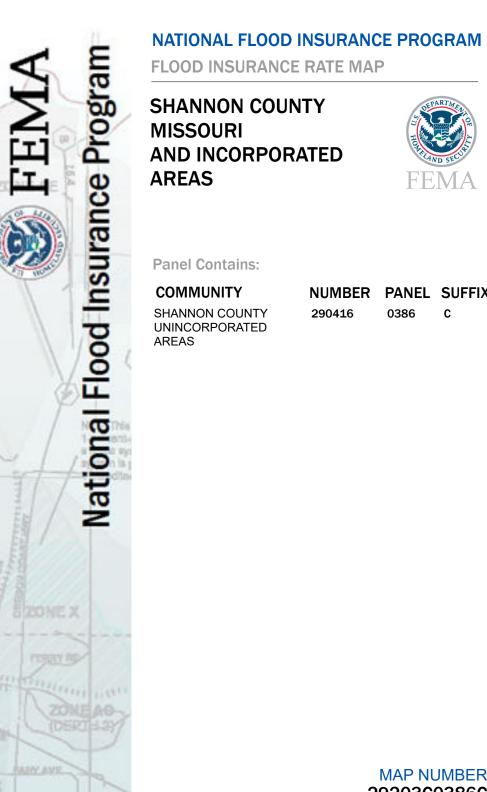
and find the elevation feature there, or alternatively use the Flood Insurance Study report for detailed

91°14'0"W SCALE



PANEL LOCATOR

)357		
	nnon unty	0380	0379	0383
030	8 00			
036	6 0367	0386	0387	0391
	0370	0388	0389	0393
	0510	055	0530	



USGS, USDA



COMMUNITY SHANNON COUNTY UNINCORPORATED

NUMBER PANEL SUFFIX 290416 0386 C

> MAP NUMBER 29203C0386C EFFECTIVE DATE

Prelim Issue Date: 02/28/2024