

37° 0'0.02" N, 90° 48'43.13" W

### **FLOOD HAZARD INFORMATION**

# **NOTES TO USERS**

For information and questions about this Flood Insurance Rate Map (FIRM), available effective flood hazard

Service Center website at https://msc.fema.gov. Available products may include previously issued Letters of Map Change, a Flood Insurance Study Report, and/or digital versions of this map. Many of these

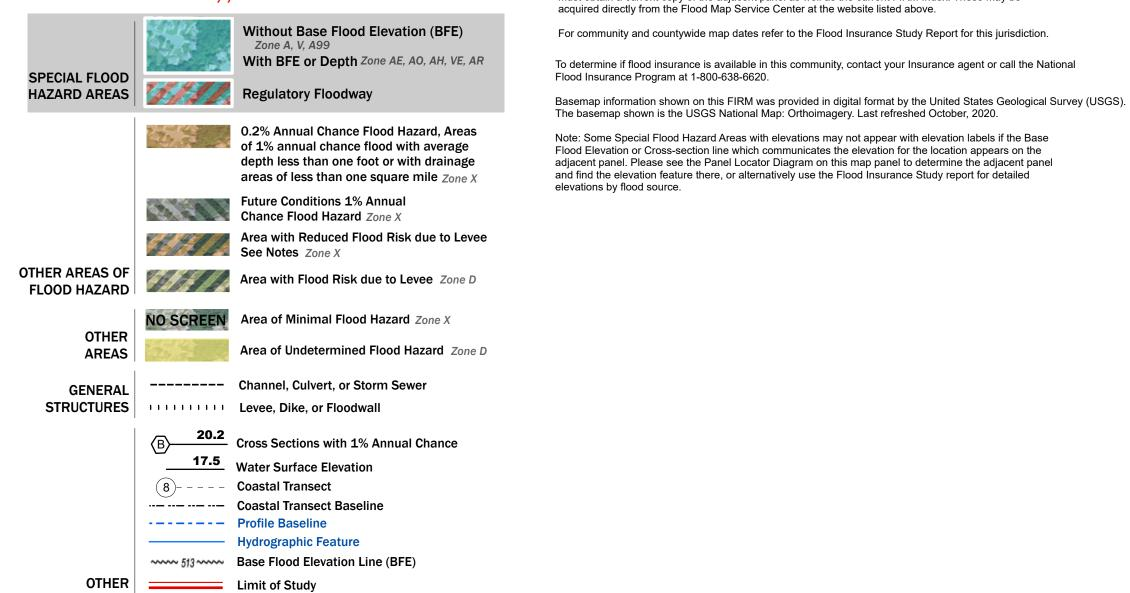
products can be downloaded from the website. Communities annexing land on adjacent FIRM panels

must obtain a current copy of the adjacent panel as well as the current FIRM Index. These may be

information for your community, or the National Flood Insurance Program (NFIP) in general, please call the FEMA Mapping and Insurance eXchange at 1-877-FEMA-MAP (1-877-336-2627) or visit the FEMA Flood Map


90°48'0"W

SEE FIS REPORT FOR DETAILED LEGEND AND INDEX MAP FOR FIRM PANEL LAYOUT THE INFORMATION DEPICTED ON THIS MAP AND SUPPORTING DOCUMENTATION ARE ALSO AVAILABLE IN DIGITAL FORMAT AT HTTPS://MSC.FEMA.GOV



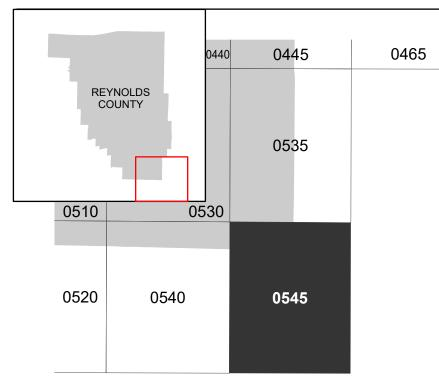
FEATURES Jurisdiction Boundary

## SCALE

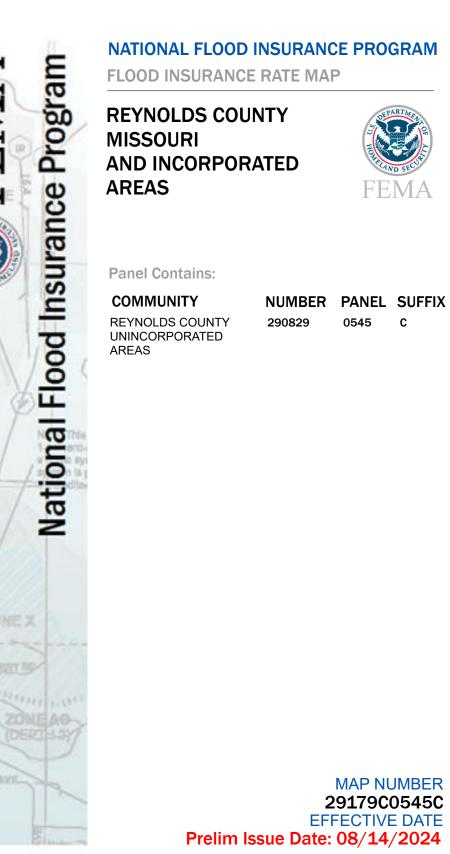


90°46'0"W

#### PANEL LOCATOR



# National Flood Insurance Program **FEMA** BIZONE X ---



0545 C

MAP NUMBER 29179C0545C **EFFECTIVE DATE**