

NATIONAL FLOOD INSURANCE PROGRAM

USGS, USDA

FLOOD HAZARD INFORMATION

90°56'0"W

90°56'0"W

NOTES TO USERS

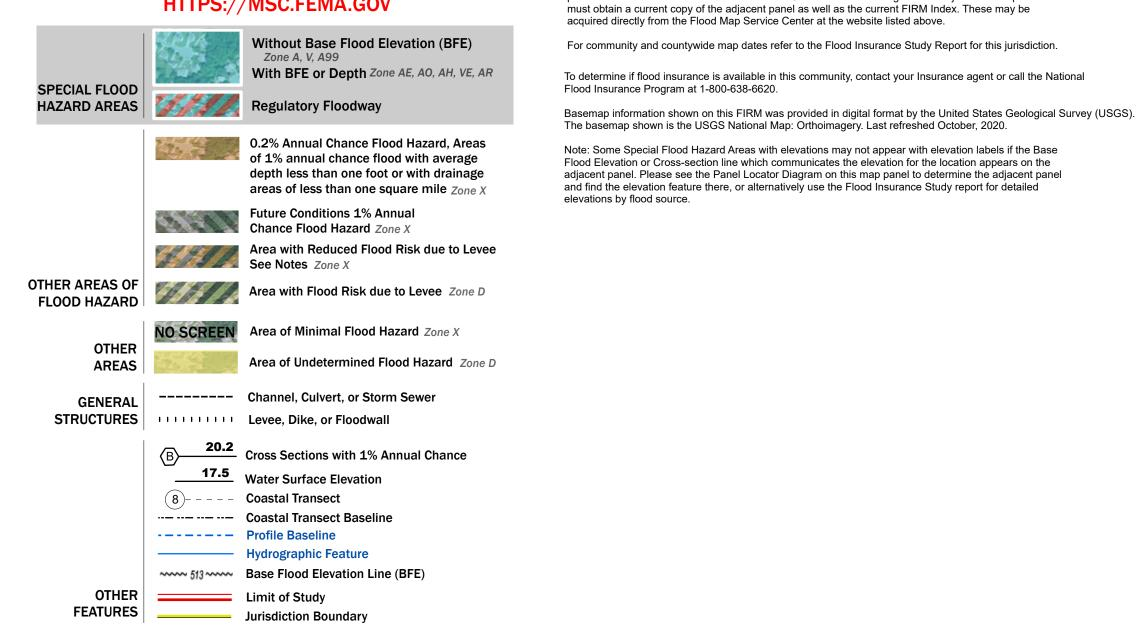
For information and questions about this Flood Insurance Rate Map (FIRM), available effective flood hazard

Service Center website at https://msc.fema.gov. Available products may include previously issued Letters of Map Change, a Flood Insurance Study Report, and/or digital versions of this map. Many of these


products can be downloaded from the website. Communities annexing land on adjacent FIRM panels

information for your community, or the National Flood Insurance Program (NFIP) in general, please call the FEMA Mapping and Insurance eXchange at 1-877-FEMA-MAP (1-877-336-2627) or visit the FEMA Flood Map

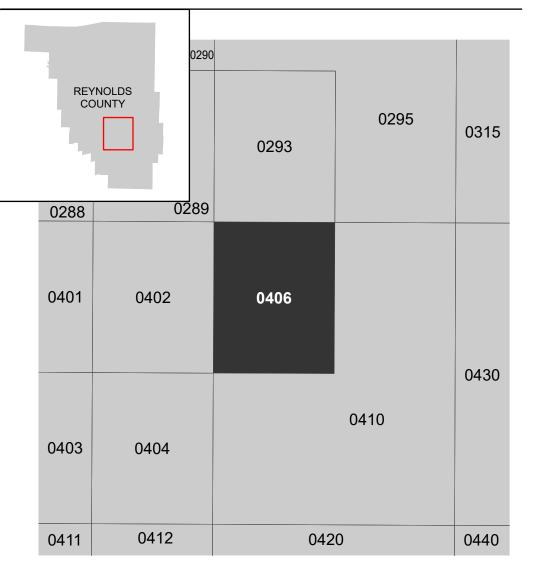
SEE FIS REPORT FOR DETAILED LEGEND AND INDEX MAP FOR FIRM PANEL LAYOUT THE INFORMATION DEPICTED ON THIS MAP AND SUPPORTING DOCUMENTATION ARE ALSO AVAILABLE IN DIGITAL FORMAT AT HTTPS://MSC.FEMA.GOV



SCALE



PANEL LOCATOR



National Flood Insurance Program FLOOD INSURANCE RATE MAP **REYNOLDS COUNTY** MISSOURI AND INCORPORATED AREAS

FEMA



Panel Contains:

COMMUNITY REYNOLDS COUNTY UNINCORPORATED AREAS

NUMBER PANEL SUFFIX 290829 0406 C

MAP NUMBER 29179C0406C EFFECTIVE DATE Prelim Issue Date: 08/14/2024