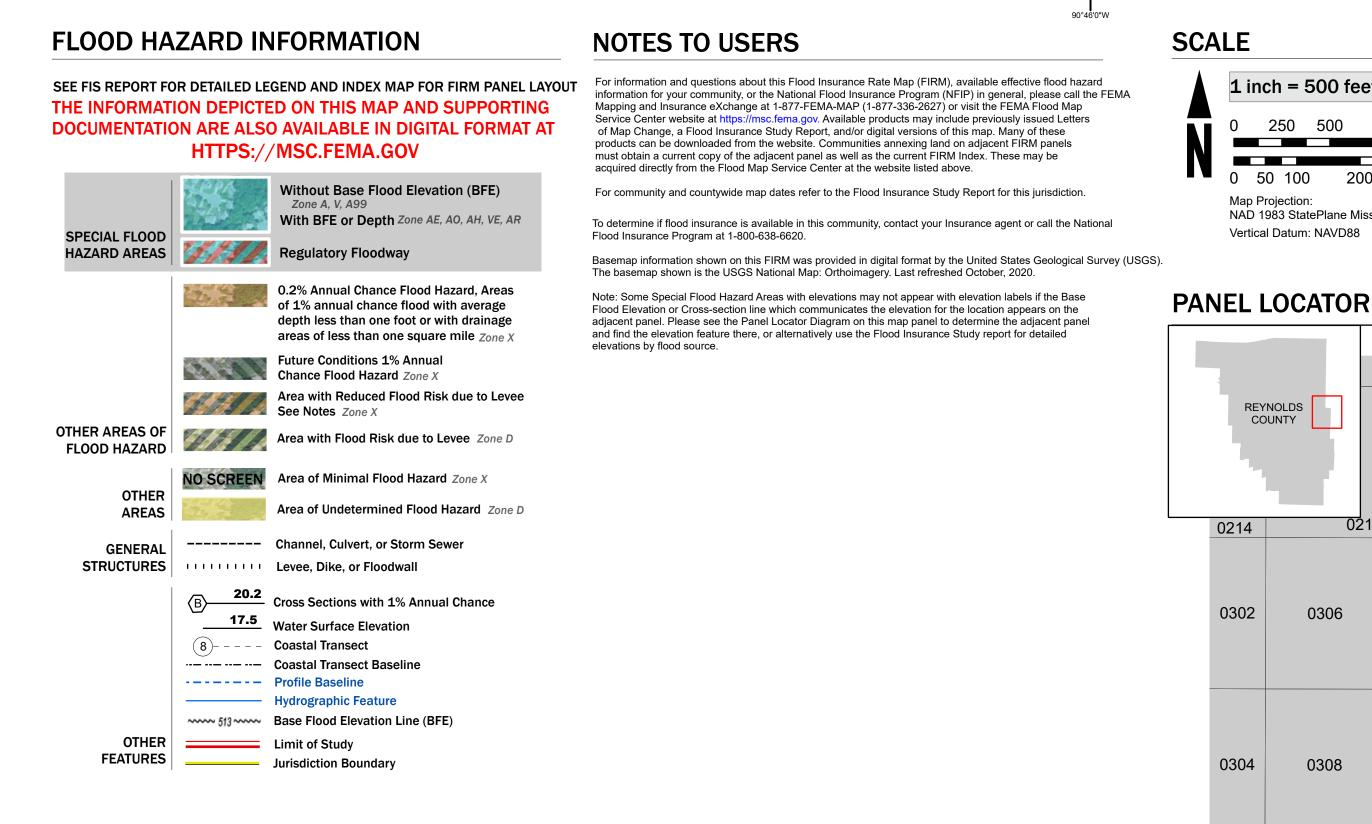

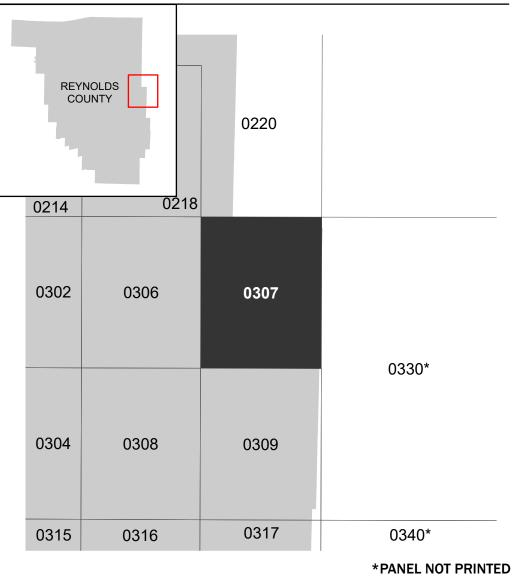


90°46'0"W

USGS, USDA







NATIONAL FLOOD INSURANCE PROGRAM National Flood Insurance Program **FEMA** FLOOD INSURANCE RATE MAP **REYNOLDS COUNTY** MISSOURI AND INCORPORATED AREAS **Panel Contains:** COMMUNITY REYNOLDS COUNTY UNINCORPORATED AREAS

NUMBER PANEL SUFFIX 290829 0307 C



MAP NUMBER 29179C0307C EFFECTIVE DATE Prelim Issue Date: 08/14/2024