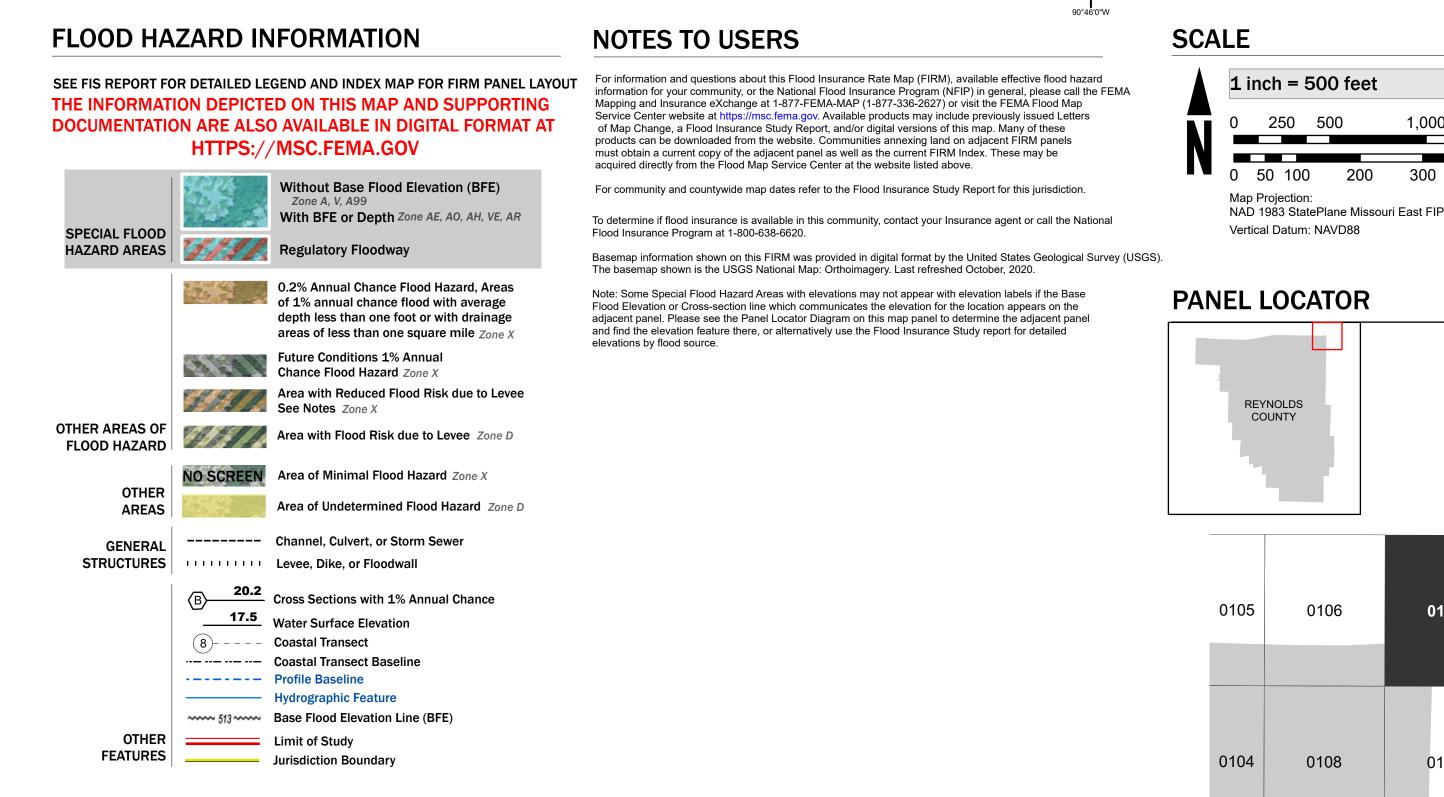



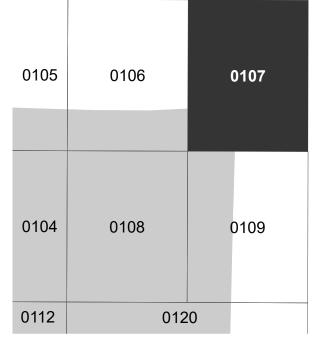
37° 37'30.03" N, 90° 45'0.02" W

37° 35'37.37" N, 90° 46'52.55" W

USGS, USDA







National Flood Insurance Program S FEMA

NATIONAL FLOOD INSURANCE PROGRAM FLOOD INSURANCE RATE MAP

REYNOLDS COUNTY MISSOURI AND INCORPORATED AREAS



Panel Contains:

COMMUNITY REYNOLDS COUNTY UNINCORPORATED AREAS

NUMBER PANEL SUFFIX 290829 0107 C

