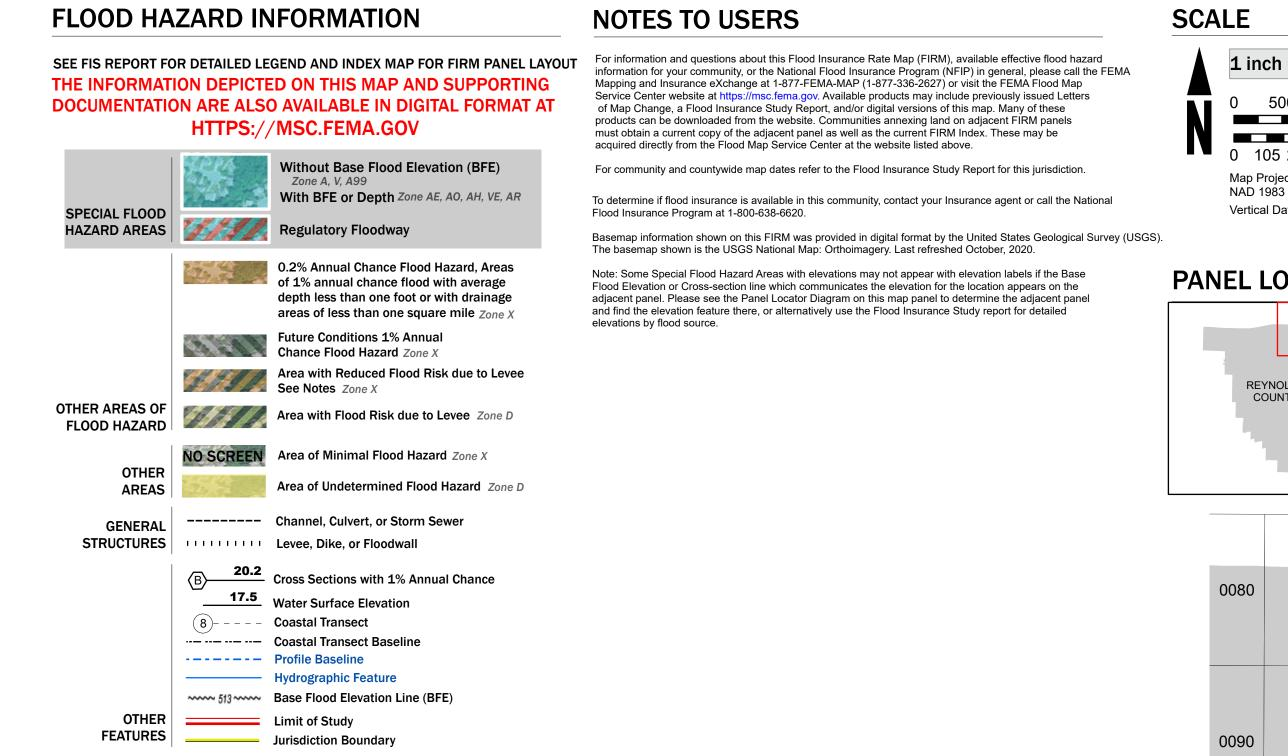


90°50'0"W


90° 52'30.02" W

37°36'0"N

90°52'0"W

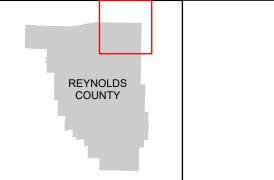


90°52'0"W



90°50'0"W

PANEL LOCATOR



0080	0005	0105		0106	0107
0080	0085		0104	0108	0109
0090	0095	0111	0112	0120	
		0113	0114		
0180	0185	0205	0202	02	10

NATIONAL FLOOD INSURANCE PROGRAM National Flood Insurance Program S FEMA FLOOD INSURANCE RATE MAP **REYNOLDS COUNTY** MISSOURI AND INCORPORATED AREAS **Panel Contains:** BIZONE X

NUMBER PANEL SUFFIX

COMMUNITY REYNOLDS COUNTY UNINCORPORATED

290829 0105 C



MAP NUMBER 29179C0105C EFFECTIVE DATE Prelim Issue Date: 08/14/2024