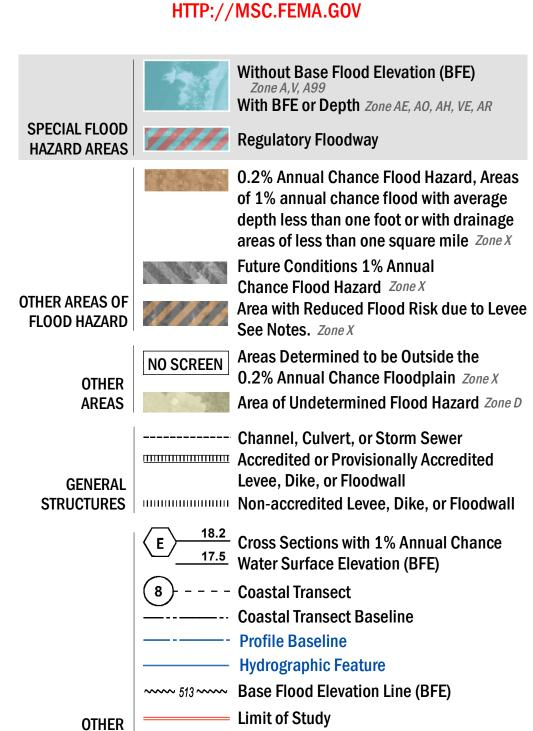


# FLOOD HAZARD INFORMATION

SEE FIS REPORT FOR DETAILED LEGEND AND INDEX MAP FOR FIRM PANEL LAYOUT THE INFORMATION DEPICTED ON THIS MAP AND SUPPORTING DOCUMENTATION ARE ALSO AVAILABLE IN DIGITAL FORMAT AT



**Jurisdiction Boundary** 

**FEATURES** 

### **NOTES TO USERS**

For information and questions about this map, available products associated with this FIRM including historic versions of this FIRM, how to order products or the National Flood Insurance Program in general, please call the FEMA Map Information eXchange at 1-877-FEMA-MAP (1-877-336-2627) or visit the FEMA Map Service Center website at http://msc.fema.gov. Available products may include previously issued Letters of Map Change, a Flood Insurance Study Report, and/or digital versions of this map. Many of these products can be ordered or obtained directly from the website. Users may determine the current map date for each FIRM panel by visiting the FEMA Map Service Center website or by calling the FEMA Map Information eXchange.

Communities annexing land on adjacent FIRM panels must obtain a current copy of the adjacent panel as well as the current FIRM Index. These may be ordered directly from the Map Service Center at the number listed

For community and countywide map dates refer to the Flood Insurance Study report for this jurisdiction. To determine if flood insurance is available in this community, contact your insurance agent or call the National

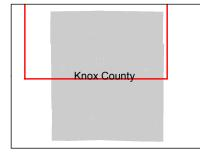
Flood Insurance Program at 1-800-638-6620. Base map information shown on this FIRM was derived from multiple sources. This information was photogrammetrically compiled at a scale of 1"=100' from aerial photography dated 2014.

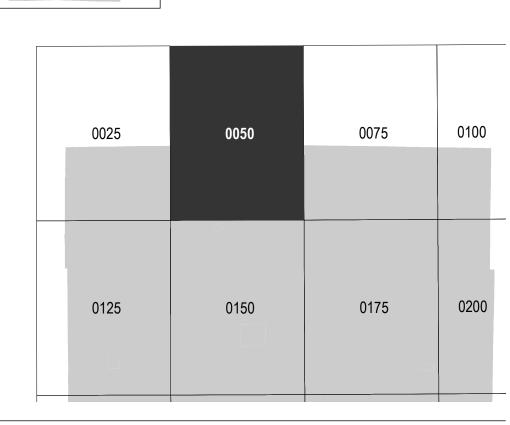
# **SCALE**

Map Projection: NAD 1983 StatePlane Missouri Central FIPS 2402 Feet; Western Hemisphere; Vertical Datum: NAVD 88 1:24,000 1 inch = 2,000 feet 8,000

4,000 2,000 ■ Meters 1,000 2,000 500

### **PANEL LOCATOR**





# NATIONAL FLOOD INSURANCE PROGRAM

FLOOD INSURANCE RATE MAP

KNOX COUNTY, **MISSOURI** and Incorporated Areas PANEL 50 of 400



**Panel Contains:** 

**COMMUNITY** 

National Flood Insurance Program

FEMA

KNOX COUNTY

NUMBER PANEL 290810 0050

SUFFIX

