

37° 24'22.52" N, 93° 9'22.53" W

37° 24'22.52" N, 93° 7'30.03" W

93°8'0"W

FLOOD HAZARD INFORMATION

NOTES TO USERS

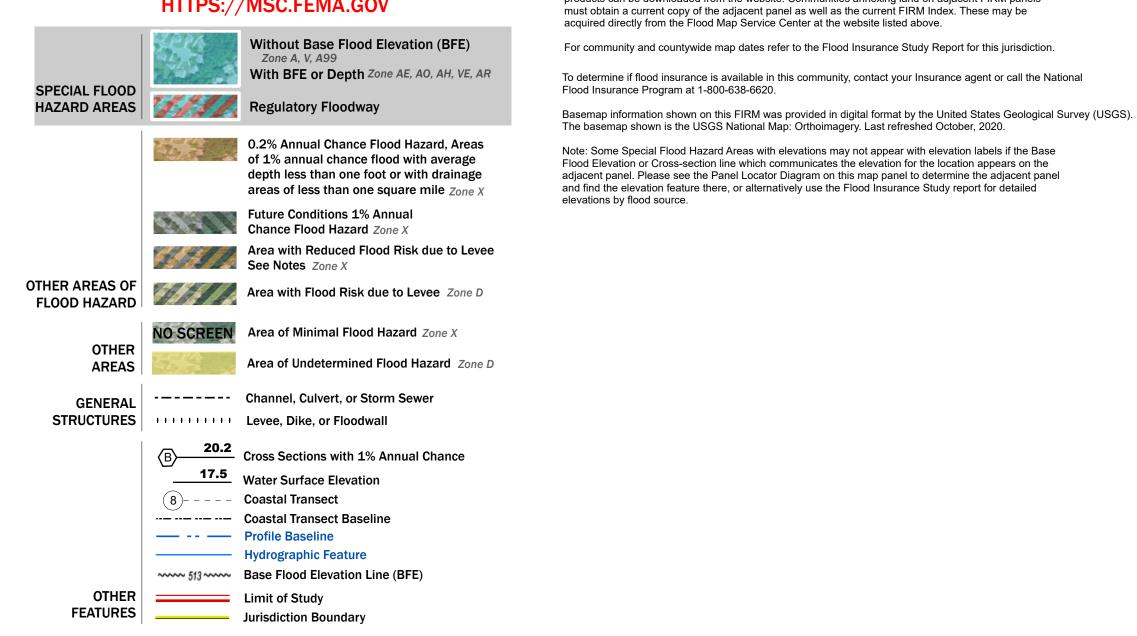
For information and questions about this Flood Insurance Rate Map (FIRM), available effective flood hazard

Service Center website at https://msc.fema.gov. Available products may include previously issued Letters of Map Change, a Flood Insurance Study Report, and/or digital versions of this map. Many of these products can be downloaded from the website. Communities annexing land on adjacent FIRM panels


information for your community, or the National Flood Insurance Program (NFIP) in general, please call the FEMA

Mapping and Insurance Information eXchange at 1-877-FEMA-MAP (1-877-336-2627) or visit the FEMA Flood Map

SEE FIS REPORT FOR DETAILED LEGEND AND INDEX MAP FOR FIRM PANEL LAYOUT THE INFORMATION DEPICTED ON THIS MAP AND SUPPORTING DOCUMENTATION ARE ALSO AVAILABLE IN DIGITAL FORMAT AT HTTPS://MSC.FEMA.GOV

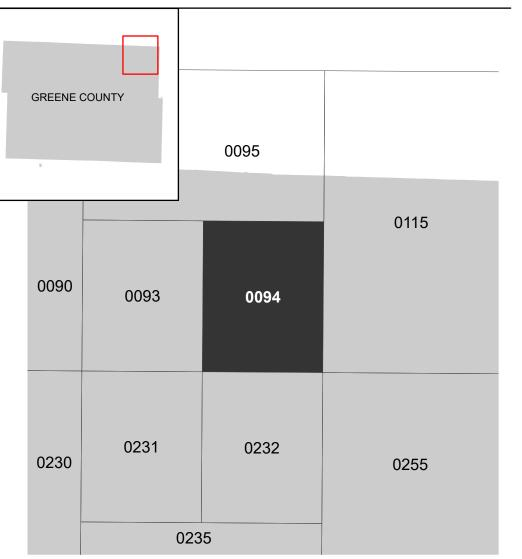


SCALE



93°8'0"W

PANEL LOCATOR



NATIONAL FLOOD INSURANCE PROGRAM FLOOD INSURANCE RATE MAP

National Flood Insurance Program **GREENE COUNTY** MISSOURI AND INCORPORATED AREAS

FEMA



Panel Contains:

COMMUNITY NUMBER PANEL SUFFIX GREENE COUNTY UNINCORPORATED 290782 0094 F AREAS FAIR GROVE 290591 0094 F CITY OF

> MAP NUMBER 29077C0094F **EFFECTIVE DATE** Prelim Issue Date: 11/18/2022