

37° 26'15.02" N, 93° 37'30.03" W

37° 26'15.02" N, 93° 33'45.03" W

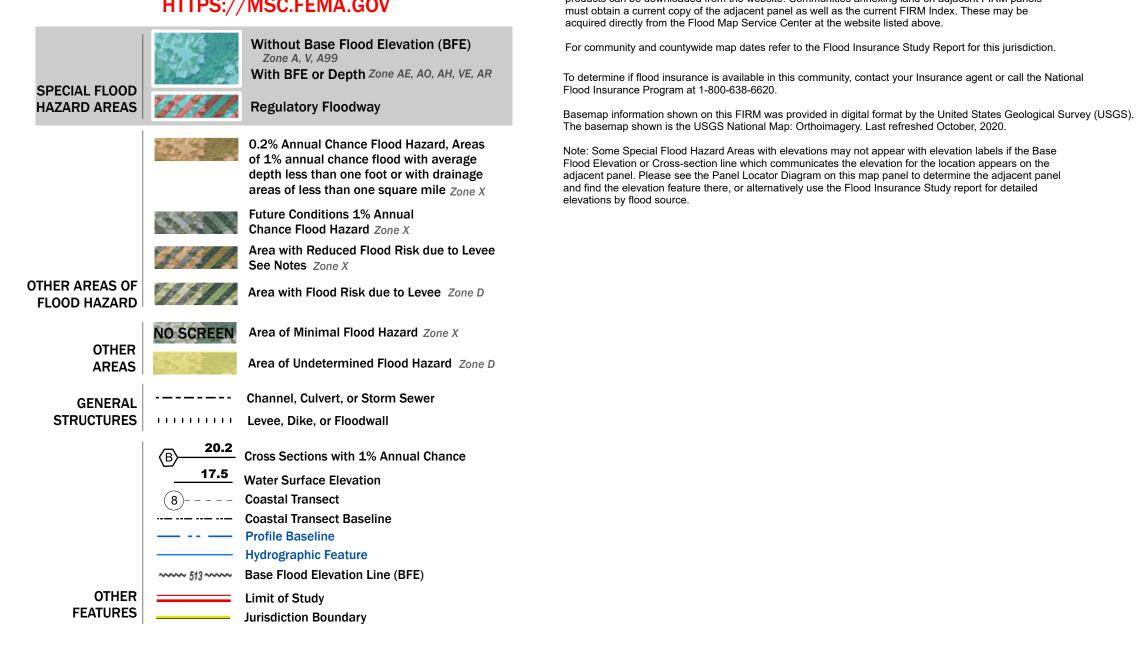
93°34'0"W

37° 22'30.02" N, 93° 33'45.03" W

## **FLOOD HAZARD INFORMATION**

# **NOTES TO USERS**

#### SEE FIS REPORT FOR DETAILED LEGEND AND INDEX MAP FOR FIRM PANEL LAYOUT THE INFORMATION DEPICTED ON THIS MAP AND SUPPORTING DOCUMENTATION ARE ALSO AVAILABLE IN DIGITAL FORMAT AT HTTPS://MSC.FEMA.GOV



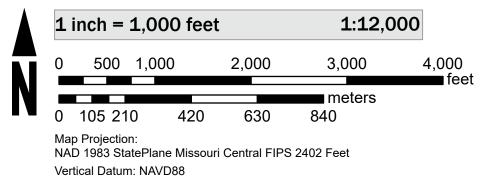
# SCALE

93°36'0"W

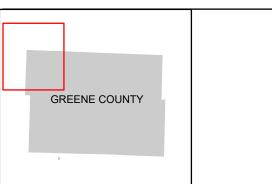
For information and questions about this Flood Insurance Rate Map (FIRM), available effective flood hazard

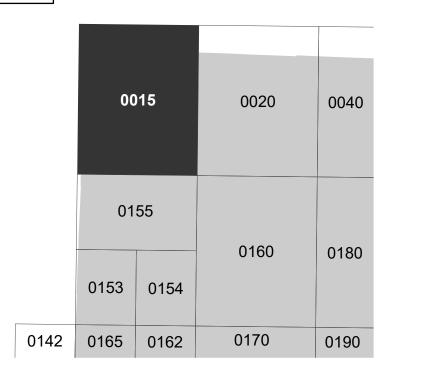
Service Center website at https://msc.fema.gov. Available products may include previously issued Letters of Map Change, a Flood Insurance Study Report, and/or digital versions of this map. Many of these products can be downloaded from the website. Communities annexing land on adjacent FIRM panels

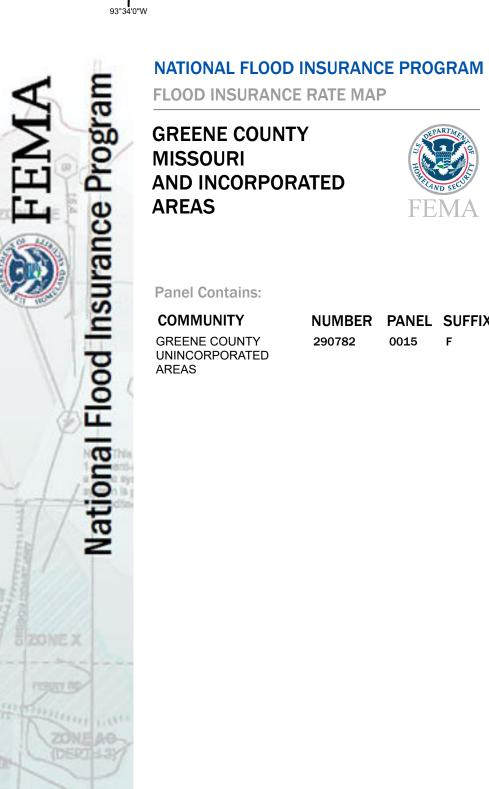
information for your community, or the National Flood Insurance Program (NFIP) in general, please call the FEMA Mapping and Insurance Information eXchange at 1-877-FEMA-MAP (1-877-336-2627) or visit the FEMA Flood Map



### PANEL LOCATOR







MAP NUMBER 29077C0015F **EFFECTIVE DATE** Prelim Issue Date: 11/18/2022



290782

NUMBER PANEL SUFFIX 0015 F