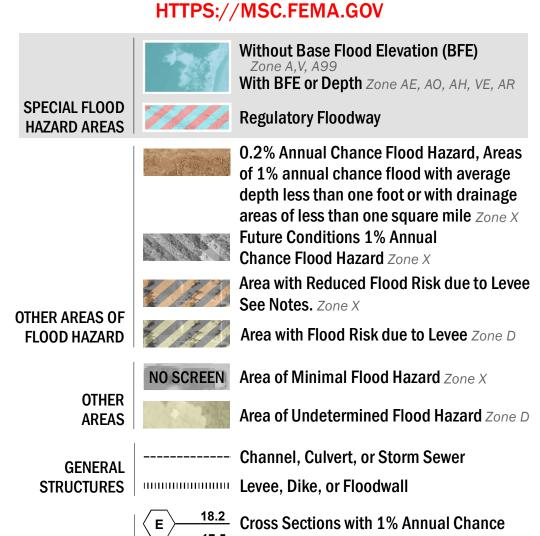


SEE FIS REPORT FOR DETAILED LEGEND AND INDEX MAP FOR FIRM PANEL LAYOUT THE INFORMATION DEPICTED ON THIS MAP AND SUPPORTING DOCUMENTATION ARE ALSO AVAILABLE IN DIGITAL FORMAT AT



17.5 Water Surface Elevation

— -- Coastal Transect Baseline

—- Profile Baseline

- Hydrographic Feature

Jurisdiction Boundary

Base Flood Elevation Line (BFE)

Limit of Study

(8) ---- Coastal Transect

OTHER

FEATURES

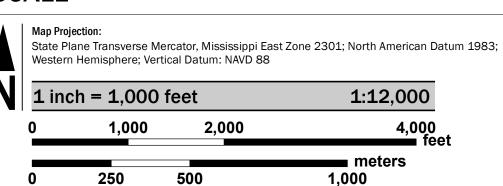
For information and questions about this Flood Insurance Rate Map (FIRM), available products associated with this FIRM, including historic versions, the current map date for each FIRM panel, how to order products, or the National Flood Insurance Program (NFIP) in general, please call the FEMA Mapping and Insurance eXchange at 1-877-FEMA-MAP (1-877-336-2627) or visit the FEMA Flood Map Service Center website at https://msc.fema.gov. Available products may include previously issued Letters of Map Change, a Flood Insurance Study Report, and/or digital versions of this map. Many of these products can be ordered or obtained

Communities annexing land on adjacent FIRM panels must obtain a current copy of the adjacent panel as well as the current FIRM Index. These may be ordered directly from the Flood Map Service Center at the number listed

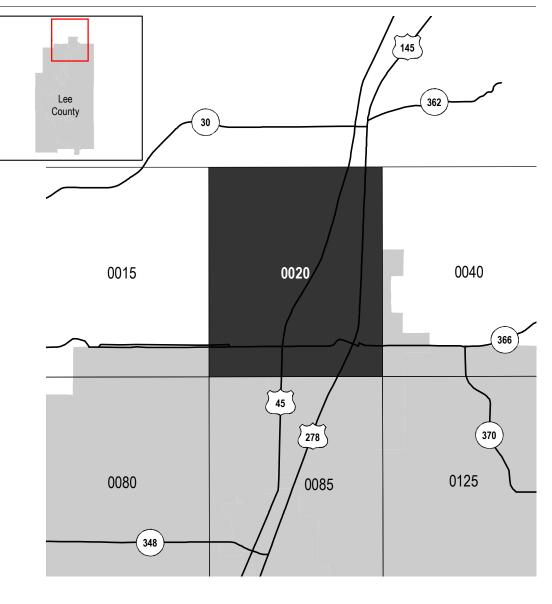
For community and countywide map dates refer to the Flood Insurance Study Report for this jurisdiction. To determine if flood insurance is available in this community, contact your Insurance agent or call the National Flood Insurance Program at 1-800-638-6620.

Base map information shown on this FIRM was provided in digital format by the Federal Emergency Management Agency and the Mississippi Automated Resource Information System (MARIS). Ortho imagery was produced by Surdex Corporation and Sanborn Mapping Company for the State of Mississippi and flown from 2013-2019 with a 1-foot ground sample distance.

0015 0020 45



PANEL LOCATOR



NATIONAL FLOOD INSURANCE PROGRAM

FLOOD INSURANCE RATE MAP LEE COUNTY, **MISSISSIPPI**

PANEL 20 OF 335

Panel Contains: COMMUNITY BALDWYN, CITY OF LEE COUNTY

National Flood Insurance Program

FEMA

NUMBER PANEL SUFFIX 280134 280227

PRELIMINARY 6/2/2023

> **VERSION NUMBER** 2.6.4.0 **MAP NUMBER** 28081C0020F MAP REVISED

