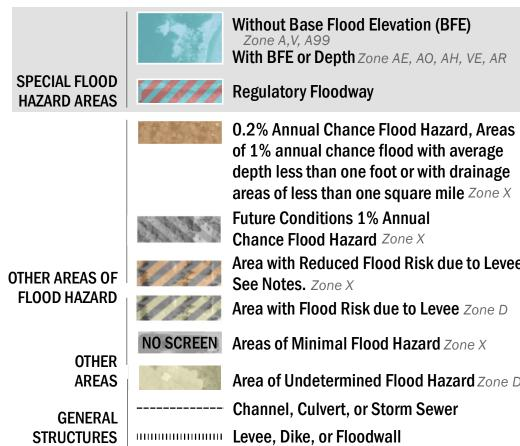


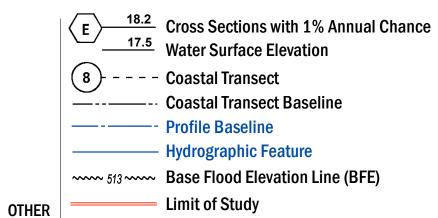
#### FLOOD HAZARD INFORMATION

SEE FIS REPORT FOR DETAILED LEGEND AND INDEX MAP FOR FIRM PANEL LAYOUT THE INFORMATION DEPICTED ON THIS MAP AND SUPPORTING **DOCUMENTATION ARE ALSO AVAILABLE IN DIGITAL FORMAT AT** HTTPS://MSC.FEMA.GOV



# Area with Reduced Flood Risk due to Levee Area with Flood Risk due to Levee Zone D

**Area of Undetermined Flood Hazard Zone D** 



**Jurisdiction Boundary** 

**FEATURES** 

#### **NOTES TO USERS**


For information and questions about this Flood Insurance Rate Map (FIRM), available products associated with this FIRM, including historic versions, the current map date for each FIRM panel, how to order products, or the National Flood Insurance Program (NFIP) in general, please call the FEMA Mapping and Insurance eXchange at 1-877-FEMA-MAP (1-877-336-2627) or visit the FEMA Flood Map Service Center website at https://msc.fema.gov. Available products may include previously issued Letters of Map Change, a Flood Insurance Study Report, and/or digital versions of this map. Many of these products can be ordered or obtained directly from the website.

Communities annexing land on adjacent FIRM panels must obtain a current copy of the adjacent panel as well as the current FIRM Index. These may be ordered directly from the Flood Map Service Center at the number listed

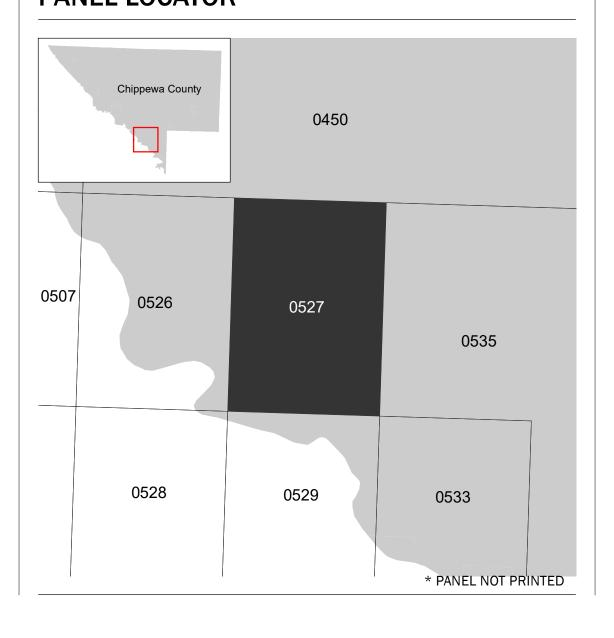
For community and countywide map dates refer to the Flood Insurance Study Report for this jurisdiction. To determine if flood insurance is available in this community, contact your Insurance agent or call the National Flood Insurance Program at 1-800-638-6620.

Base map information shown on this FIRM was provided in digital format by the United States Department of Agriculture National Resource Conservation Service (USDA-NRCS). This information was derived from digital orthophotography at a 1-meter resolution from photography dated 2017.

### **SCALE**



## **PANEL LOCATOR**



Flood Insurance Program FEMA National S ZONE X

NATIONAL FLOOD INSURANCE PROGRAM

FLOOD INSURANCE RATE MAP CHIPPEWA COUNTY, MINNESOTA And Incorporated Areas

PANEL **527** of **575** 

Panel Contains: COMMUNITY

CHIPPEWA COUNTY

NUMBER 270066

**PRELIMINARY** 

12/20/2022

**VERSION NUMBER** 2.6.4.6 **MAP NUMBER** 27023C0527D **EFFECTIVE DATE** 

PANEL SUFFIX

0527