

95° 37' 30"

11111

11/10

1 pm

1 p

< E (

(8)

\_\_\_\_\_ \_ \_ \_ .

\_\_\_\_\_

SPECIAL FLOOD

HAZARD AREAS

**OTHER AREAS OF** 

FLOOD HAZARD

OTHER

AREAS

GENERAL

OTHER

FEATURES

STRUCTURES

HTTPS://MSC.FEMA.GOV

Zone A,V, A99

**Regulatory Floodway** 

Without Base Flood Elevation (BFE)

With BFE or Depth Zone AE, AO, AH, VE, AR

0.2% Annual Chance Flood Hazard, Areas

of 1% annual chance flood with average depth less than one foot or with drainage

areas of less than one square mile *Zone X* 

Area with Reduced Flood Risk due to Levee

Area with Flood Risk due to Levee Zone D

Area of Undetermined Flood Hazard Zone D

<u>18.2</u> Cross Sections with 1% Annual Chance

Future Conditions 1% Annual

Chance Flood Hazard Zone X

See Notes. Zone X

**NO SCREEN** Areas of Minimal Flood Hazard Zone X

----- Channel, Culvert, or Storm Sewer

<u>17.5</u> Water Surface Elevation

**Coastal Transect** 

-- Profile Baseline

**Coastal Transect Baseline** 

Hydrographic Feature

**Jurisdiction Boundary** 

----- Base Flood Elevation Line (BFE)

Limit of Study

Levee, Dike, or Floodwall

## NOTES TO USERS

For information and questions about this Flood Insurance Rate Map (FIRM), available products associated SEE FIS REPORT FOR DETAILED LEGEND AND INDEX MAP FOR FIRM PANEL LAYOUT with this FIRM, including historic versions, the current map date for each FIRM panel, how to order THE INFORMATION DEPICTED ON THIS MAP AND SUPPORTING products, or the National Flood Insurance Program (NFIP) in general, please call the FEMA Mapping and Insurance eXchange at 1-877-FEMA-MAP (1-877-336-2627) or visit the FEMA Flood DOCUMENTATION ARE ALSO AVAILABLE IN DIGITAL FORMAT AT Map Service Center website at https://msc.fema.gov. Available products may include previously issued Letters of Map Change, a Flood Insurance Study Report, and/or digital versions of this map. Many of these products can be ordered or obtained directly from the website.

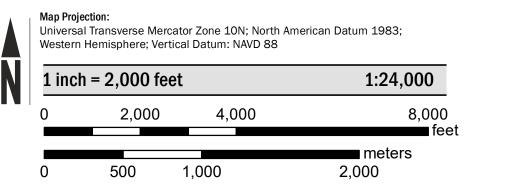
Communities annexing land on adjacent FIRM panels must obtain a current copy of the adjacent panel as well as the current FIRM Index. These may be ordered directly from the Flood Map Service Center at the number listed above.

For community and countywide map dates refer to the Flood Insurance Study Report for this jurisdiction.

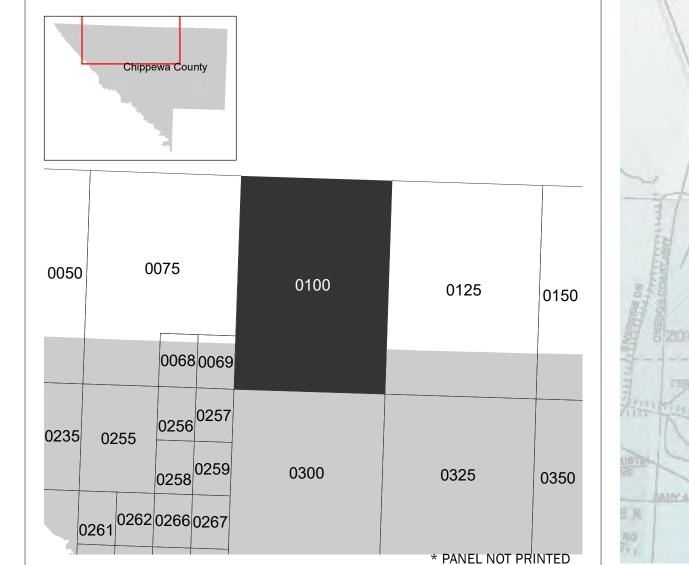
To determine if flood insurance is available in this community, contact your Insurance agent or call the National Flood Insurance Program at 1-800-638-6620.

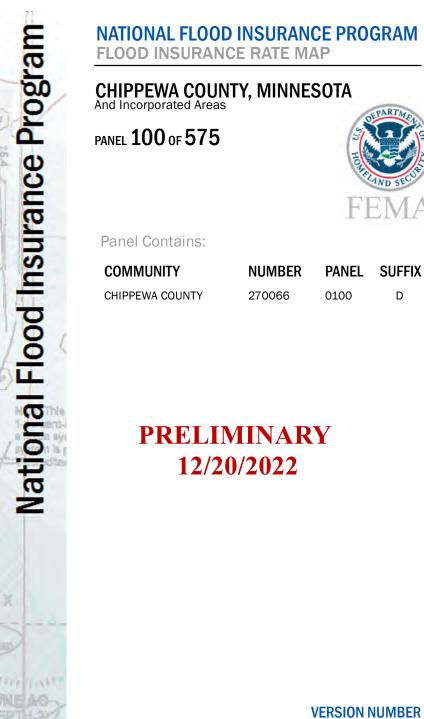
Base map information shown on this FIRM was provided in digital format by the United States Department of Agriculture National Resource Conservation Service (USDA-NRCS). This information was derived from digital orthophotography at a 1-meter resolution from photography dated 2017.

## SCALE









2.6.4.6

MAP NUMBER 27023C0100D

**EFFECTIVE DATE** 

FEMA