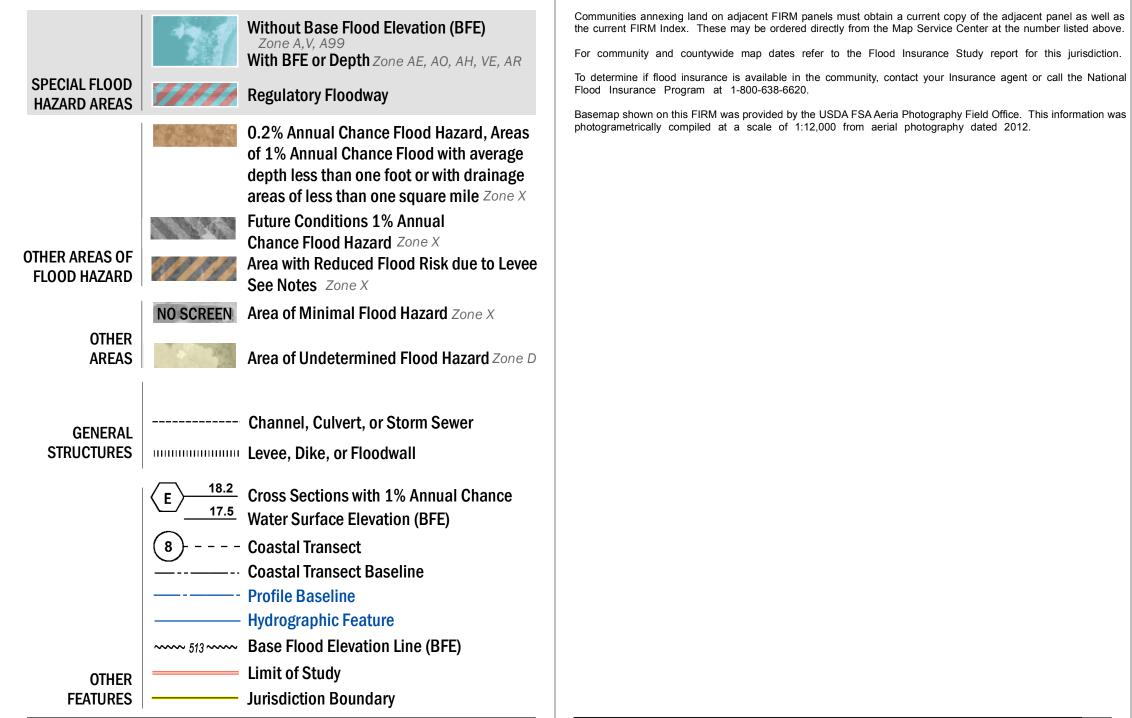


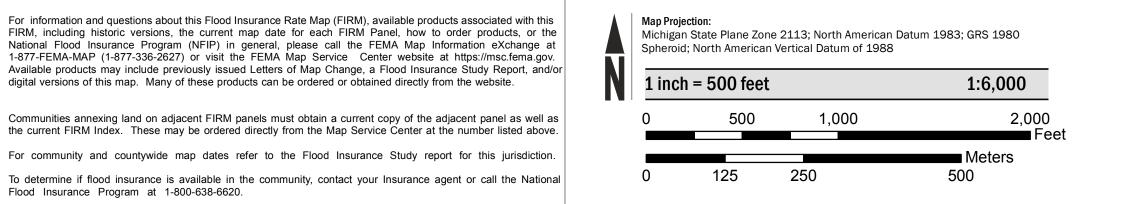
FLOOD HAZARD INFORMATION

NOTES TO USERS

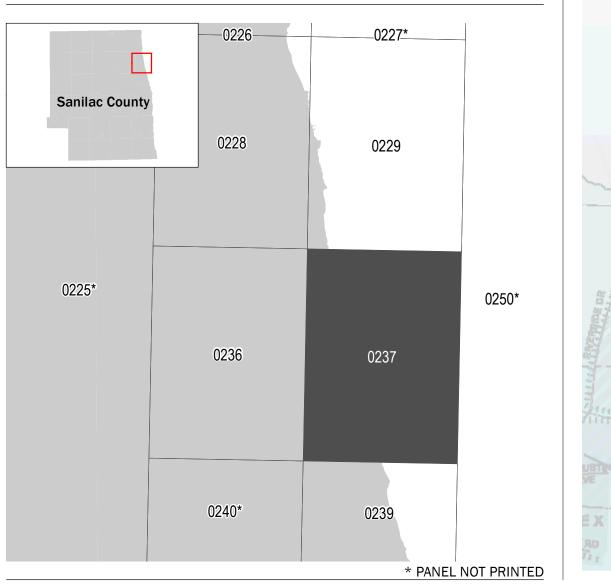
SEE FIS REPORT FOR DETAILED LEGEND AND INDEX MAP FOR FIRM PANEL LAYOUT THE INFORMATION DEPICTED ON THIS MAP AND SUPPORTING DOCUMENTATION ARE ALSO AVAILABLE IN DIGITAL FORMAT AT HTTPS://MSC.FEMA.GOV



SCALE







National Flood Insurance Program NATIONAL FLOOD INSURANCE PROGRAM FLOOD INSURANCE RATE MAP SANILAC COUNTY, MICHIGAN (All Jurisdictions) PANEL 237 OF 595 Panel Contains: COMMUNITY PANEL SUFFIX NUMBER FORESTER, TOWNSHIP OF 260771 0237 **PRELIMINARY SEPTEMBER 13, 2019 VERSION NUMBER** 2.5.3.1 **MAP NUMBER** 26151C0237C MAP REVISED

С

FEMA