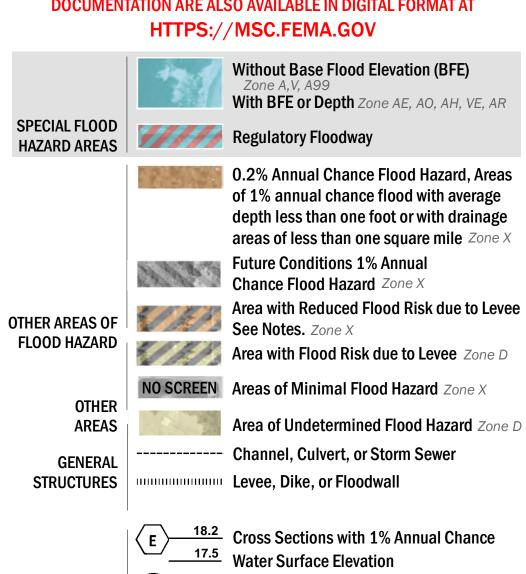


SEE FIS REPORT FOR DETAILED LEGEND AND INDEX MAP FOR FIRM PANEL LAYOUT THE INFORMATION DEPICTED ON THIS MAP AND SUPPORTING **DOCUMENTATION ARE ALSO AVAILABLE IN DIGITAL FORMAT AT** 



**Coastal Transect** 

--------- Profile Baseline

OTHER

**FEATURES** 

**Coastal Transect Baseline** 

Hydrographic Feature

**Jurisdiction Boundary** 

----- 513 ---- Base Flood Elevation Line (BFE)


**Limit of Study** 

For information and questions about this Flood Insurance Rate Map (FIRM), available products associated with this FIRM, including historic versions, the current map date for each FIRM panel, how to order products, or the National Flood Insurance Program (NFIP) in general, please call the FEMA Map Information eXchange at 1-877-FEMA-MAP (1-877-336-2627) or visit the FEMA Flood Map Service Center website at https://msc.fema.gov. Available products may include previously issued Letters of Map Change, a Flood Insurance Study Report, and/or digital versions of this map. Many of these products can be ordered or obtained directly from the website.

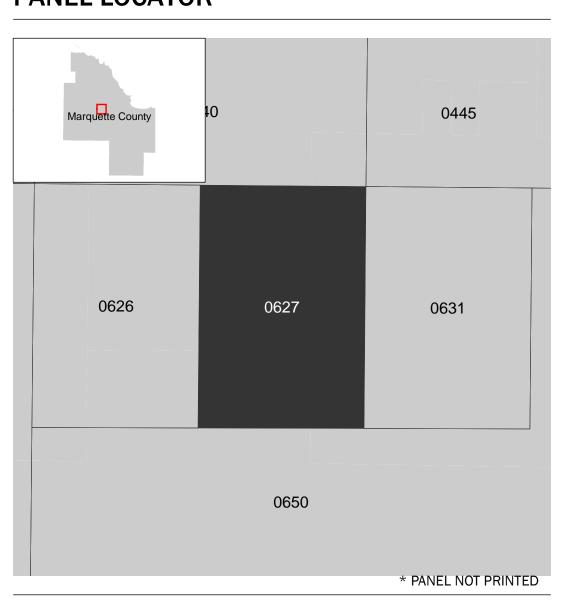
Communities annexing land on adjacent FIRM panels must obtain a current copy of the adjacent panel as well as the current FIRM Index. These may be ordered directly from the Flood Map Service Center at the number listed

For community and countywide map dates refer to the Flood Insurance Study Report for this jurisdiction. To determine if flood insurance is available in this community, contact your Insurance agent or call the National Flood Insurance Program at 1-800-638-6620.

Base map information shown on this FIRM was derived from multiple sources. County and municipality boundaries were provided by the Michigan Center for Geographic Information. Water lines, water areas, roads, and railroads were provided by the Michigan Center for Shared Solutions and Technology Partnerships. Public Land Suvey System information was provided by the Michigan Department of Natural Resources. Imagery was provided in digital format by the United States Department of Agriculture (USDA). The imagery information was derived from digital orthophotography in 2016 at a 2-foot resolution.



## PANEL LOCATOR



Flood Insurance Program NATIONAL FLOOD INSURANCE PROGRAM FEMA FLOOD INSURANCE RATE MAP MARQUETTE COUNTY, MICHIGAN All Jurisdictions PANEL 627 OF 1425 Panel Contains: COMMUNITY NUMBER

National

SZONEX

PANEL SUFFIX ISHPEMING, CITY OF 0627 260133 ISHPEMING, TOWNSHIP 261390 0627 OF TILDEN, TOWNSHIP OF 261287 0627

> **PRELIMINARY** 10/19/2021

> > **VERSION NUMBER** 2.5.3.6 **MAP NUMBER** 26103C0627E **MAP REVISED**