

NOTES TO USERS

For information and questions about this Flood Insurance Rate Map (FIRM), available products associated

with this FIRM, including historic versions, the current map date for each FIRM panel, how to order

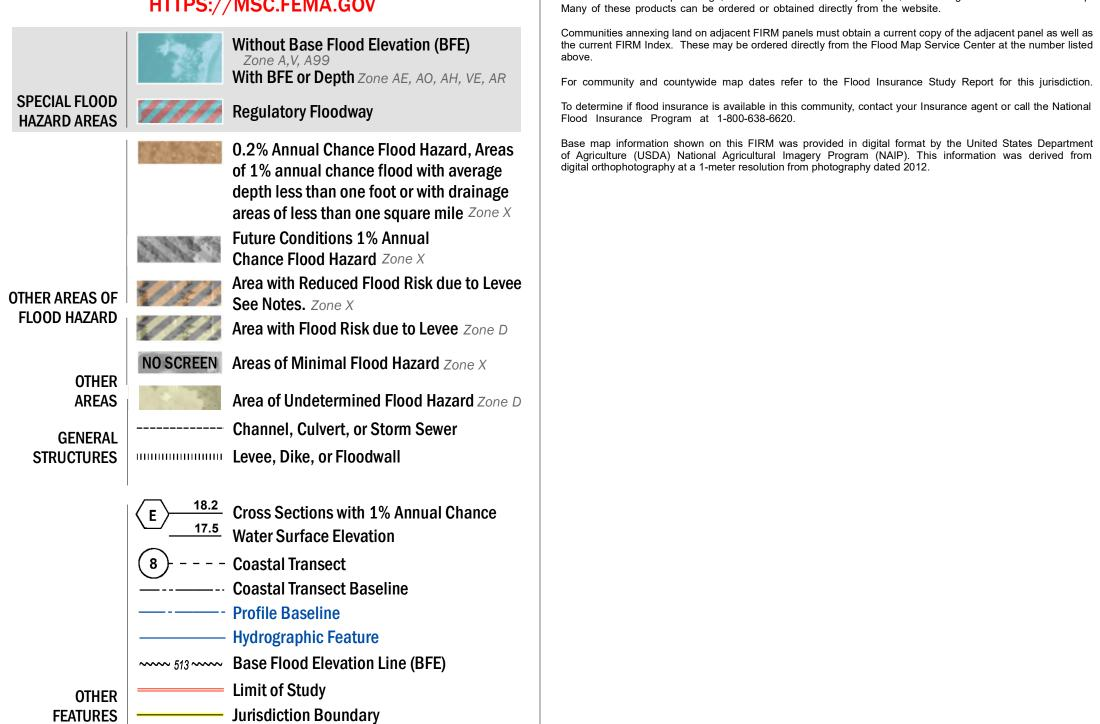
products, or the National Flood Insurance Program (NFIP) in general, please call the FEMA Map Information eXchange at 1-877-FEMA-MAP (1-877-336-2627) or visit the FEMA Flood

Map Service Center website at https://msc.fema.gov. Available products may include previously

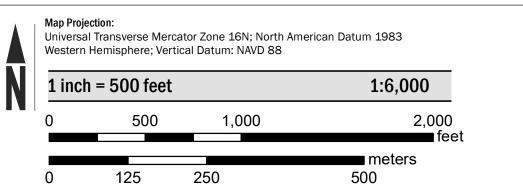
issued Letters of Map Change, a Flood Insurance Study Report, and/or digital versions of this map.

FLOOD HAZARD INFORMATION

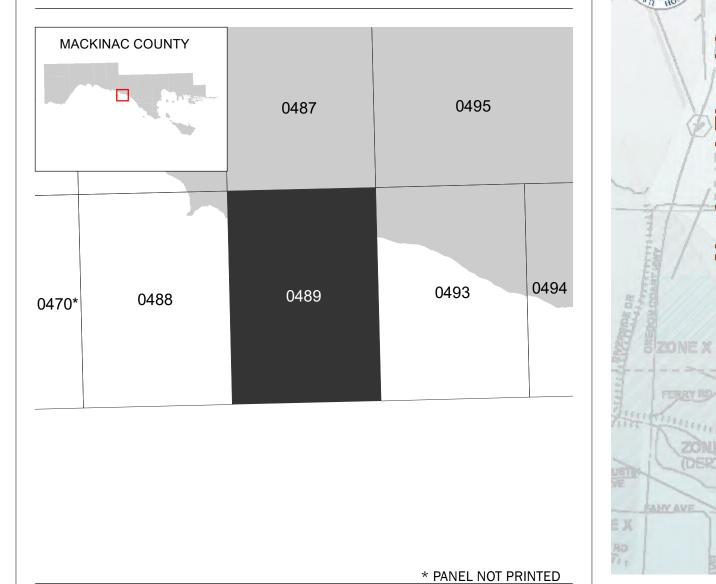
SEE FIS REPORT FOR DETAILED LEGEND AND INDEX MAP FOR FIRM PANEL LAYOUT THE INFORMATION DEPICTED ON THIS MAP AND SUPPORTING DOCUMENTATION ARE ALSO AVAILABLE IN DIGITAL FORMAT AT HTTPS://MSC.FEMA.GOV



SCALE



PANEL LOCATOR



National Flood Insurance Program NATIONAL FLOOD INSURANCE PROGRAM FLOOD INSURANCE RATE MAP MACKINAC COUNTY, MICHIGAN (All Jurisdictions) PANEL 489 OF 1150 Panel Contains: COMMUNITY NUMBER MORAN, TOWNSHIP OF 260443 **PRELIMINARY** 9/30/2020

FEMA

VERSION NUMBER 2.4.3.5

PANEL SUFFIX

С

0489

MAP NUMBER 26097C0489C

EFFECTIVE DATE