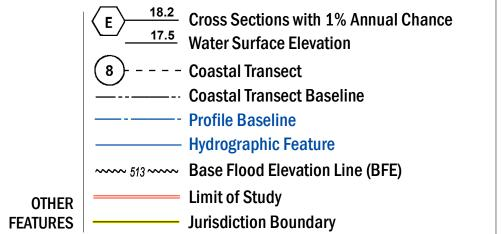


FEMA

## **FLOOD HAZARD INFORMATION** SEE FIS REPORT FOR DETAILED LEGEND AND INDEX MAP FOR FIRM PANEL LAYOUT THE INFORMATION DEPICTED ON THIS MAP AND SUPPORTING **DOCUMENTATION ARE ALSO AVAILABLE IN DIGITAL FORMAT AT** HTTPS://MSC.FEMA.GOV Without Base Flood Elevation (BFE) above. Zone A,V, A99 With BFE or Depth Zone AE, AO, AH, VE, AR **SPECIAL FLOOD** Regulatory Floodway HAZARD AREAS Flood Insurance Program at 1-800-638-6620. 0.2% Annual Chance Flood Hazard, Areas of 1% annual chance flood with average depth less than one foot or with drainage areas of less than one square mile *Zone X* Future Conditions 1% Annual 19 11 25 **Chance Flood Hazard** *Zone X* Area with Reduced Flood Risk due to Levee 1h **OTHER AREAS OF** See Notes. Zone X FLOOD HAZARD Area with Flood Risk due to Levee Zone D 1 h **NO SCREEN** Areas of Minimal Flood Hazard Zone X OTHER Area of Undetermined Flood Hazard Zone D AREAS ----- Channel, Culvert, or Storm Sewer GENERAL Levee, Dike, or Floodwall STRUCTURES



## NOTES TO USERS

For information and questions about this Flood Insurance Rate Map (FIRM), available products associated with this FIRM, including historic versions, the current map date for each FIRM panel, how to order products, or the National Flood Insurance Program (NFIP) in general, please call the FEMA Map Information eXchange at 1-877-FEMA-MAP (1-877-336-2627) or visit the FEMA Flood Map Service Center website at https://msc.fema.gov. Available products may include previously issued Letters of Map Change, a Flood Insurance Study Report, and/or digital versions of this map. Many of these products can be ordered or obtained directly from the website.

Communities annexing land on adjacent FIRM panels must obtain a current copy of the adjacent panel as well as the current FIRM Index. These may be ordered directly from the Flood Map Service Center at the number listed

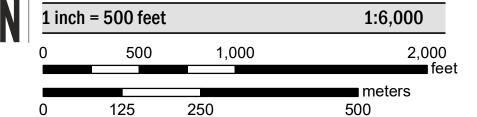
For community and countywide map dates refer to the Flood Insurance Study Report for this jurisdiction.

To determine if flood insurance is available in this community, contact your Insurance agent or call the National

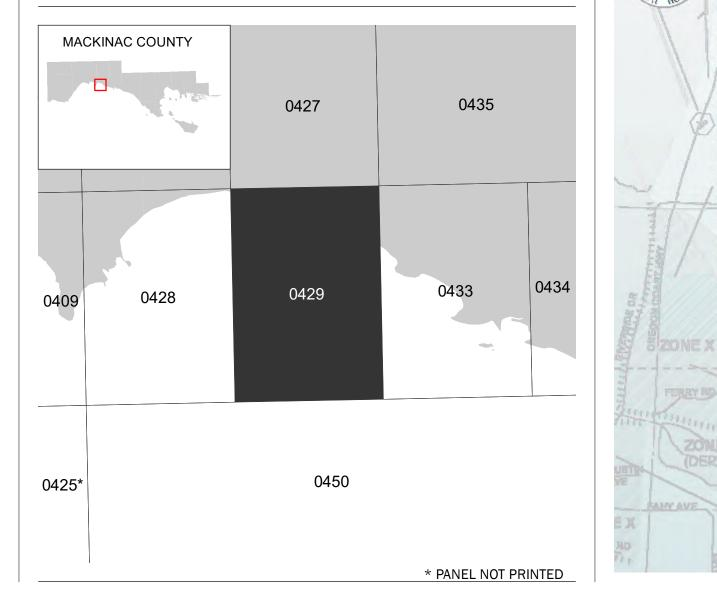
Base map information shown on this FIRM was provided in digital format by the United States Department of Agriculture (USDA) National Agricultural Imagery Program (NAIP). This information was derived from digital orthophotography at a 1-meter resolution from photography dated 2012.

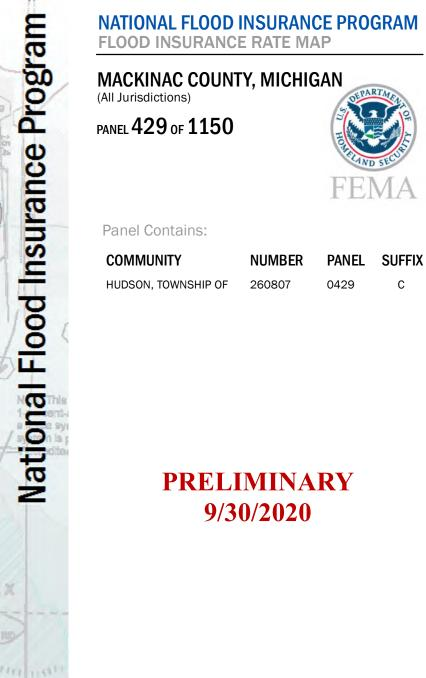
## SCALE

Map Projection: Universal Transverse Mercator Zone 16N; North American Datum 1983 Western Hemisphere; Vertical Datum: NAVD 88









**VERSION NUMBER** 2.4.3.5

С

MAP NUMBER 26097C0429C

**EFFECTIVE DATE**