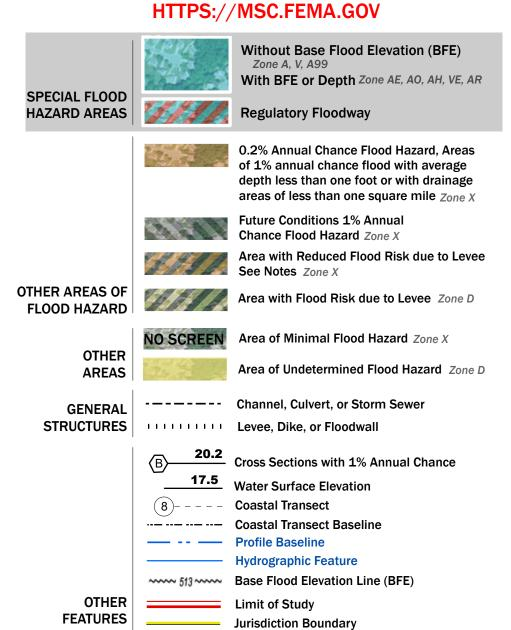


DOCUMENTATION ARE ALSO AVAILABLE IN DIGITAL FORMAT AT



Service Center website at https://msc.fema.gov. Available products may include previously issued Letters of Map Change, a Flood Insurance Study Report, and/or digital versions of this map. Many of these products can be downloaded from the website. Communities annexing land on adjacent FIRM panels must obtain a current copy of the adjacent panel as well as the current FIRM Index. These may be acquired directly from the Flood Map Service Center at the website listed above.


For community and countywide map dates refer to the Flood Insurance Study Report for this jurisdiction.

Flood Insurance Program at 1-800-638-6620. Basemap information shown on this FIRM was provided in digital format by the United States Geological Survey (USGS). The basemap shown is the USGS National Map: Orthoimagery. Last refreshed October, 2020.

To determine if flood insurance is available in this community, contact your Insurance agent or call the National

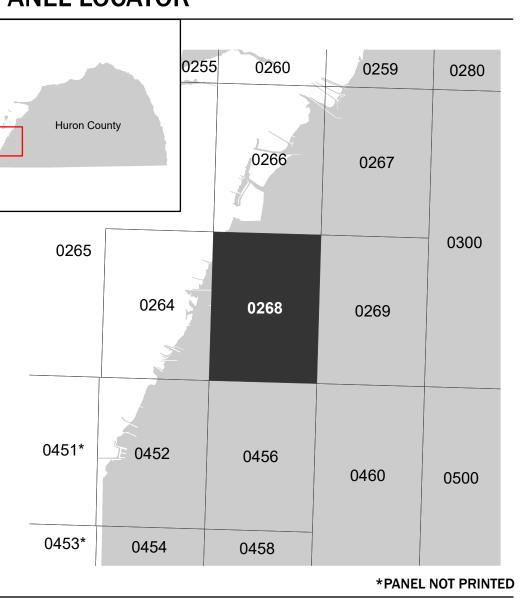
Note: Some Special Flood Hazard Areas with elevations may not appear with elevation labels if the Base Flood Elevation or Cross-section line which communicates the elevation for the location appears on the adjacent panel. Please see the Panel Locator Diagram on this map panel to determine the adjacent panel and find the elevation feature there, or alternatively use the Flood Insurance Study report for detailed elevations by flood source.

▲ Limit of Moderate Wave Action (LiMWA) LIMIT OF MODERATE WAVE ACTION: Zone AE has been divided by a Limit of ModerateWave Action (LiMWA). The LiMWA represents the approximate landward limit of the 1.5-foot breaking wave. The effects of wave hazards between Zone VE and the LiMWA (or between the shoreline and the LiMWA for areas where Zone VE is not identified) will be similar to, but less severe than, those in Zone VE.



NAD 1983 UTM Zone 17N Vertical Datum: NAVD88

PANEL LOCATOR




HURON COUNTY MICHIGAN ALL JURISDICTIONS



Panel Contains:



NUMBER PANEL SUFFIX 260628 0268 E



MAP NUMBER 26063C0268E **EFFECTIVE DATE Prelim Issue Date: 11/30/2023**