

43° 46'52.53" N,

83°28'0"W

## **FLOOD HAZARD INFORMATION**

## **NOTES TO USERS**

For information and questions about this Flood Insurance Rate Map (FIRM), available effective flood hazard

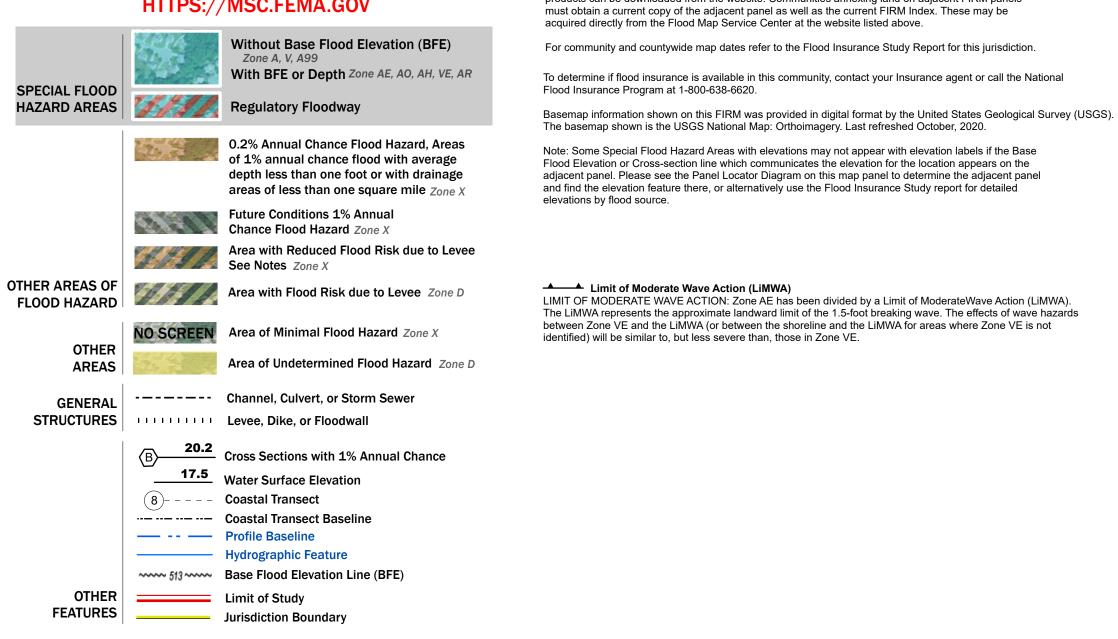
Service Center website at https://msc.fema.gov. Available products may include previously issued Letters of Map Change, a Flood Insurance Study Report, and/or digital versions of this map. Many of these products can be downloaded from the website. Communities annexing land on adjacent FIRM panels

information for your community, or the National Flood Insurance Program (NFIP) in general, please call the FEMA

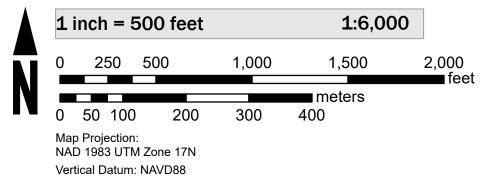
Mapping and Insurance Information eXchange at 1-877-FEMA-MAP (1-877-336-2627) or visit the FEMA Flood Map

SEE FIS REPORT FOR DETAILED LEGEND AND INDEX MAP FOR FIRM PANEL LAYOUT THE INFORMATION DEPICTED ON THIS MAP AND SUPPORTING DOCUMENTATION ARE ALSO AVAILABLE IN DIGITAL FORMAT AT HTTPS://MSC.FEMA.GOV

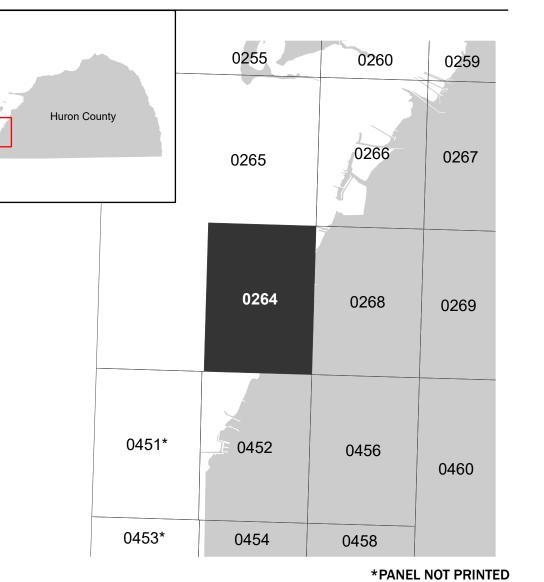
83°28'0"W



## SCALE



## PANEL LOCATOR



NATIONAL FLOOD INSURANCE PROGRAM National Flood Insurance Program **FEMA** FLOOD INSURANCE RATE MAP HURON COUNTY MICHIGAN ALL JURISDICTIONS **Panel Contains:** COMMUNITY TOWNSHIP OF FAIRHAVEN TOWNSHIP OF SEBEWAING Prelim Issue Date: 11/30/2023

MAP NUMBER 26063C0264E **EFFECTIVE DATE** 

NUMBER PANEL SUFFIX 260628 0264 E 260860 0264 E

83°26'0"W