

83°6'0"W

______83° 5'37.52" W

FLOOD HAZARD INFORMATION

NOTES TO USERS

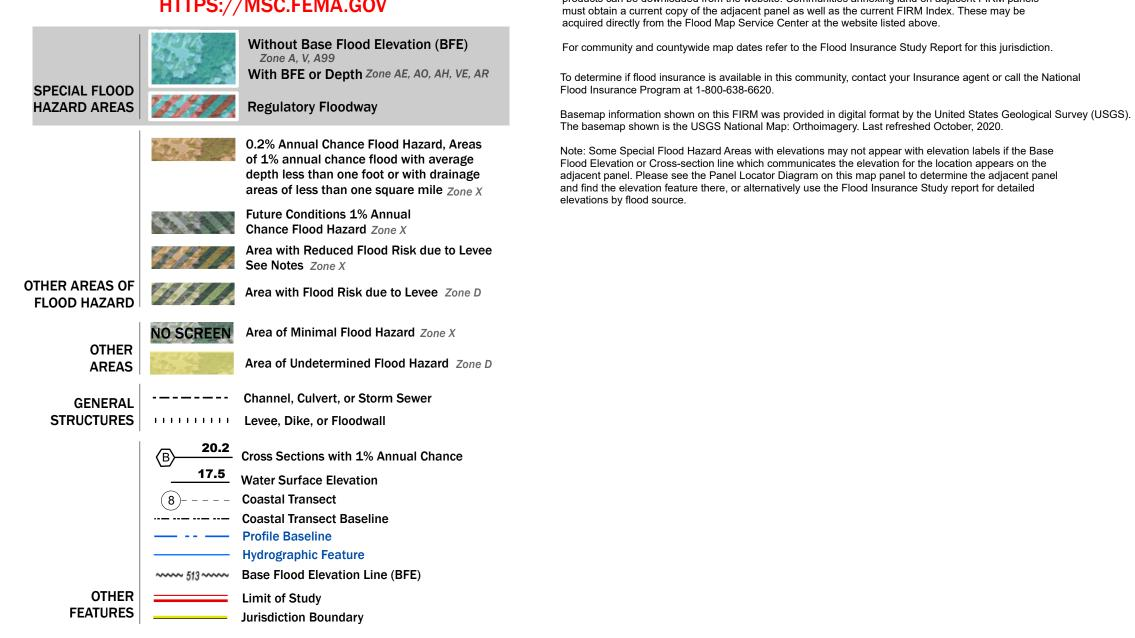
For information and questions about this Flood Insurance Rate Map (FIRM), available effective flood hazard

Service Center website at https://msc.fema.gov. Available products may include previously issued Letters of Map Change, a Flood Insurance Study Report, and/or digital versions of this map. Many of these products can be downloaded from the website. Communities annexing land on adjacent FIRM panels

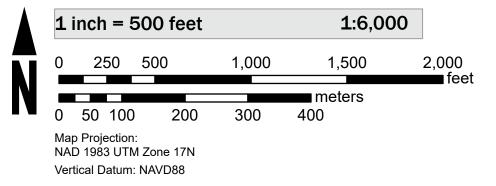
information for your community, or the National Flood Insurance Program (NFIP) in general, please call the FEMA

Mapping and Insurance Information eXchange at 1-877-FEMA-MAP (1-877-336-2627) or visit the FEMA Flood Map

SEE FIS REPORT FOR DETAILED LEGEND AND INDEX MAP FOR FIRM PANEL LAYOUT THE INFORMATION DEPICTED ON THIS MAP AND SUPPORTING DOCUMENTATION ARE ALSO AVAILABLE IN DIGITAL FORMAT AT HTTPS://MSC.FEMA.GOV

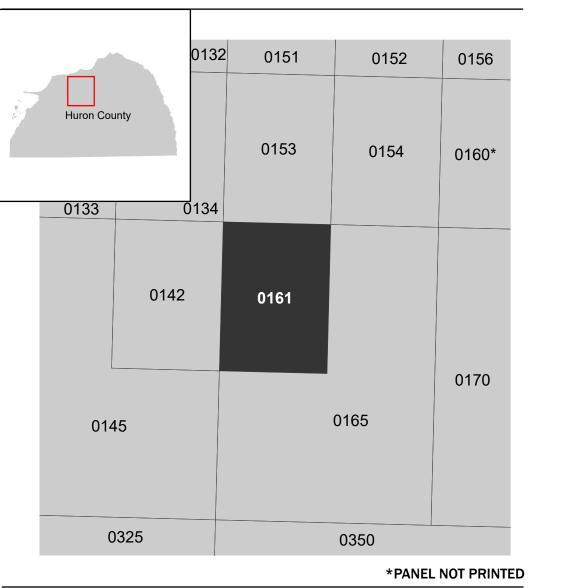


SCALE



83°6'0"W

PANEL LOCATOR



NATIONAL FLOOD INSURANCE PROGRAM National Flood Insurance Program **FEMA** FLOOD INSURANCE RATE MAP HURON COUNTY MICHIGAN ALL JURISDICTIONS **Panel Contains:** NUMBER PANEL SUFFIX COMMUNITY TOWNSHIP OF LAKE 260254 TOWNSHIP OF 260661 MEADE TOWNSHIP OF 260616 CHANDLER TOWNSHIP OF HUME 260792



MAP NUMBER

0161

0161

0161 E

0161 E

F

E