

44° 1'52.53" N, 83° 0'0.02" W

83°0'0"W

FLOOD HAZARD INFORMATION

NOTES TO USERS

For information and questions about this Flood Insurance Rate Map (FIRM), available effective flood hazard

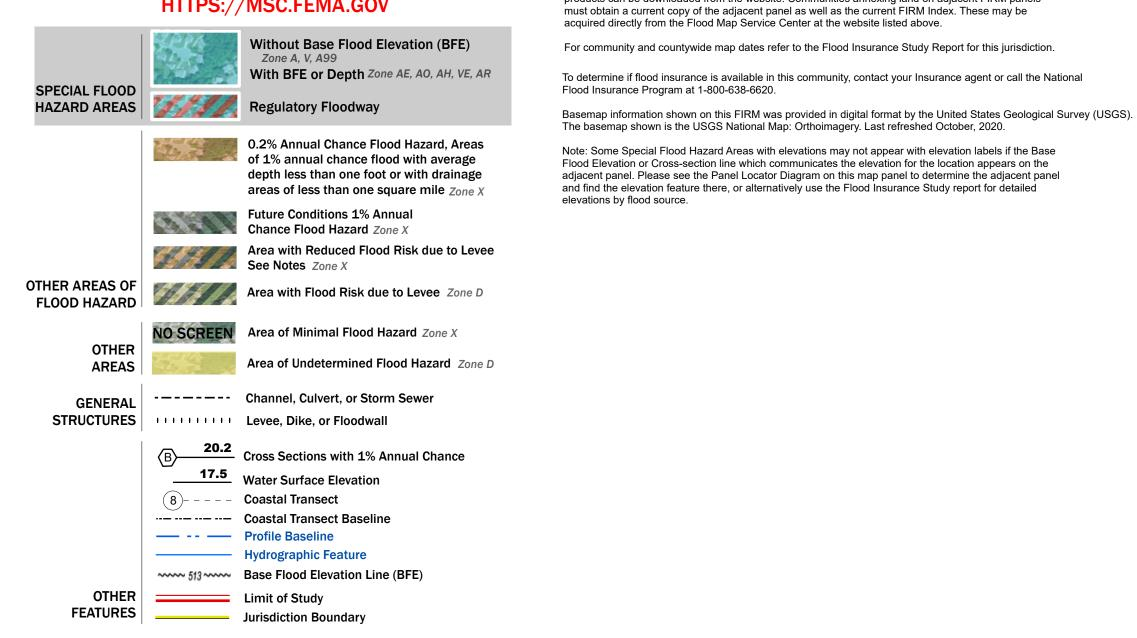
Service Center website at https://msc.fema.gov. Available products may include previously issued Letters of Map Change, a Flood Insurance Study Report, and/or digital versions of this map. Many of these products can be downloaded from the website. Communities annexing land on adjacent FIRM panels

information for your community, or the National Flood Insurance Program (NFIP) in general, please call the FEMA


Mapping and Insurance Information eXchange at 1-877-FEMA-MAP (1-877-336-2627) or visit the FEMA Flood Map

SEE FIS REPORT FOR DETAILED LEGEND AND INDEX MAP FOR FIRM PANEL LAYOUT THE INFORMATION DEPICTED ON THIS MAP AND SUPPORTING DOCUMENTATION ARE ALSO AVAILABLE IN DIGITAL FORMAT AT HTTPS://MSC.FEMA.GOV

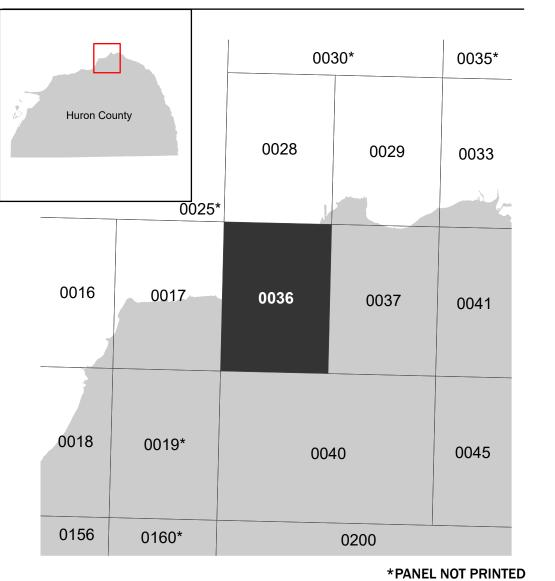
83°0'0"W



SCALE



PANEL LOCATOR



82°58'0"W NATIONAL FLOOD INSURANCE PROGRAM National Flood Insurance Program **FEMA** FLOOD INSURANCE RATE MAP HURON COUNTY MICHIGAN **ALL JURISDICTIONS Panel Contains:** NUMBER PANEL SUFFIX COMMUNITY TOWNSHIP OF 260617 0036 E POINTE AUX BARQUES TOWNSHIP OF 260290 0036 E PORT AUSTIN VILLAGE OF PORT 260618 0036 E AUSTIN

> MAP NUMBER 26063C0036E **EFFECTIVE DATE** Prelim Issue Date: 11/30/2023

82°58'0"W