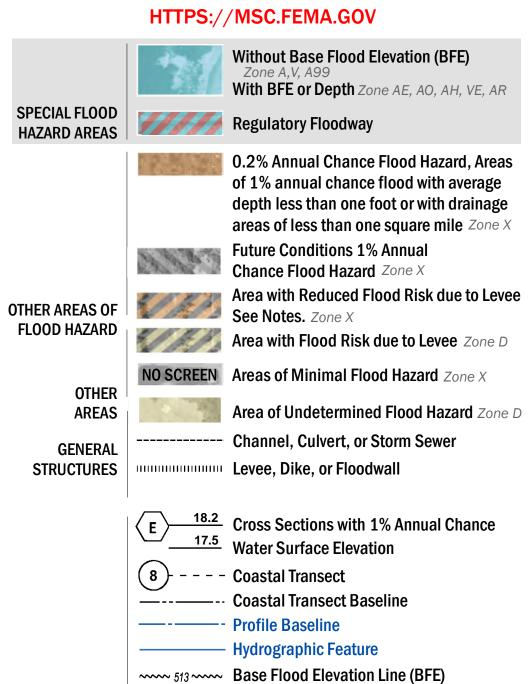


SEE FIS REPORT FOR DETAILED LEGEND AND INDEX MAP FOR FIRM PANEL LAYOUT THE INFORMATION DEPICTED ON THIS MAP AND SUPPORTING DOCUMENTATION ARE ALSO AVAILABLE IN DIGITAL FORMAT AT



Limit of Study

Jurisdiction Boundary

OTHER

FEATURES


For information and questions about this Flood Insurance Rate Map (FIRM), available products associated with this FIRM, including historic versions, the current map date for each FIRM panel, how to order products, or the National Flood Insurance Program (NFIP) in general, please call the FEMA Map Information eXchange at 1-877-FEMA-MAP (1-877-336-2627) or visit the FEMA Flood Map Service Center website at https://msc.fema.gov. Available products may include previously issued Letters of Map Change, a Flood Insurance Study Report, and/or digital versions of this map. Many of these products can be ordered or obtained directly from the website.

Communities annexing land on adjacent FIRM panels must obtain a current copy of the adjacent panel as well as the current FIRM Index. These may be ordered directly from the Flood Map Service Center at the number listed

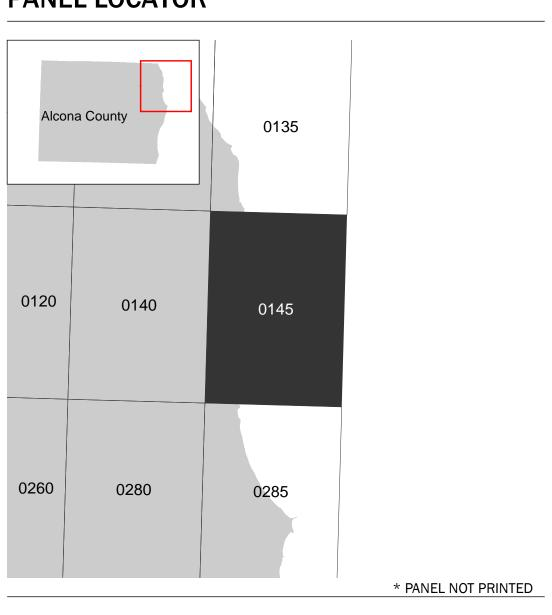
For community and countywide map dates refer to the Flood Insurance Study Report for this jurisdiction. To determine if flood insurance is available in this community, contact your Insurance agent or call the National Flood Insurance Program at 1-800-638-6620.

Base map information shown on this FIRM was provided in digital format by the National Oceanic and Atmosphere Administration (NOAA), Post, Buckley, Schuh and Jernigan, Inc. (PBS&J), United States Geological Survey (USGS), Michigan Center for Geographic Information (MCGI) and the Center for Shared Solutions and Technology Partnerships (CSSTP). This information was derived from digital orthophotography at a 1-meter resolution from photography dated 2009.

LIMIT OF MODERATE WAVE ACTION: Zone AE has been divided by a Limit of Moderate Wave Action (LiMWA). The LiMWA represents the approximate landward limit of the 1.5-foot breaking wave. The effects of wave hazards between Zone VE and the LiMWA (or between the shoreline and the LiMWA for areas where Zone VE is not identified) will be similar to, but less severe than, those in the Zone VE. Limit of Moderate Wave Action (LiMWA)



PANEL LOCATOR



NATIONAL FLOOD INSURANCE PROGRAM

FLOOD INSURANCE RATE MAP ALCONA COUNTY, MICHIGAN (All Jurisdictions)



Panel Contains:

Flood Insurance Program

National

COMMUNITY NUMBER PANEL SUFFIX ALCONA, TOWNSHIP OF 260996 0145 HAYNES, TOWNSHIP OF 260274 0145

PRELIMINARY 9/15/2020

> **VERSION NUMBER** 2.6.4.0 **MAP NUMBER** 26001C0145E MAP REVISED