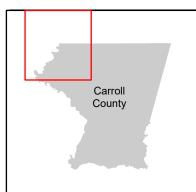
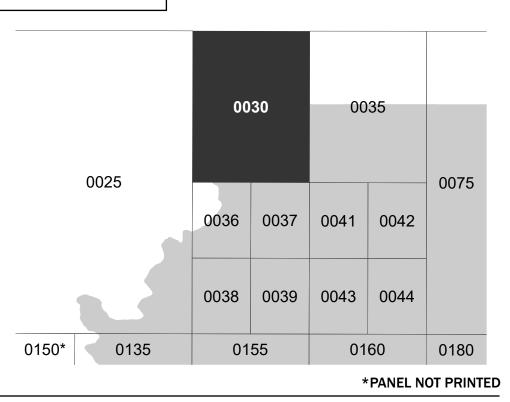


and find the elevation feature there, or alternatively use the Flood Insurance Study report for detailed elevations by flood source.

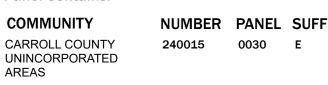




CARROLL COUNTY

AREAS

0030 E



MAP NUMBER 24013C0030E **EFFECTIVE DATE Prelim Issue Date: 05/31/2024**