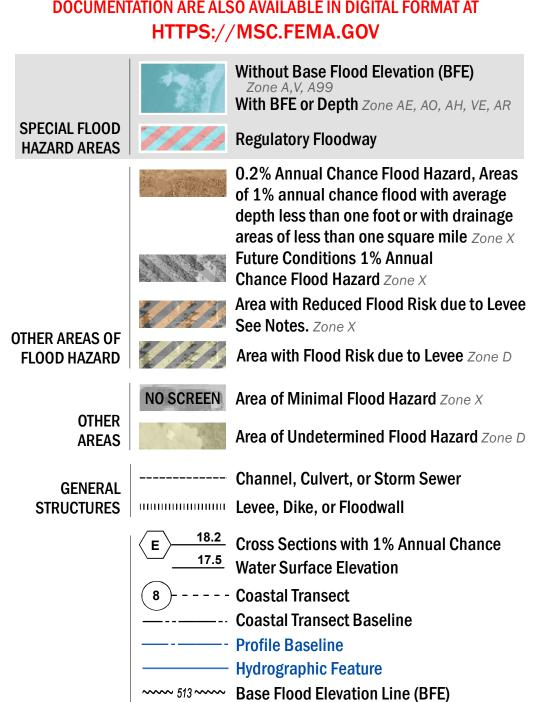


FLOOD HAZARD INFORMATION

SEE FIS REPORT FOR DETAILED LEGEND AND INDEX MAP FOR FIRM PANEL LAYOUT THE INFORMATION DEPICTED ON THIS MAP AND SUPPORTING **DOCUMENTATION ARE ALSO AVAILABLE IN DIGITAL FORMAT AT**



Limit of Study

Jurisdiction Boundary

OTHER

FEATURES

NOTES TO USERS

For information and questions about this Flood Insurance Rate Map (FIRM), available products associated with this FIRM, including historic versions, the current map date for each FIRM panel, how to order products, or the National Flood Insurance Program (NFIP) in general, please call the FEMA Mapping and Insurance eXchange at 1-877-FEMA-MAP (1-877-336-2627) or visit the FEMA Flood Map Service Center website at 1-872-FEMA-MAP (1-877-336-2627) or visit the FEMA Flood Map Service Center website at 1-872-FEMA-MAP (1-877-336-2627) or visit the FEMA Flood Map Service Center website at 1-872-FEMA-MAP (1-877-336-2627) or visit the FEMA Flood Map Service Center website at 1-872-FEMA-MAP (1-877-336-2627) or visit the FEMA Flood Map Service Center website at 1-872-FEMA-MAP (1-877-336-2627) or visit the FEMA Flood Map Service Center website at 1-872-FEMA-MAP (1-877-336-2627) or visit the FEMA Flood Map Service Center website at 1-872-FEMA-MAP (1-877-336-2627) or visit the FEMA Flood Map Service Center website at 1-872-FEMA-MAP (1-877-336-2627) or visit the FEMA Flood Map Service Center website at 1-872-FEMA-MAP (1-877-336-2627) or visit the FEMA Flood Map Service Center website at 1-872-FEMA-MAP (1-877-336-2627) or visit the FEMA Flood Map Service Center website at 1-872-FEMA-MAP (1-877-336-2627) or visit the FEMA Flood Map Service Center website at 1-872-FEMA-MAP (1-877-336-2627) or visit the FEMA-MAP (1-877-3 https://msc.fema.gov. Available products may include previously issued Letters of Map Change, a Flood Insurance Study Report, and/or digital versions of this map. Many of these products can be ordered or obtained

Communities annexing land on adjacent FIRM panels must obtain a current copy of the adjacent panel as well as the current FIRM Index. These may be ordered directly from the Flood Map Service Center at the number listed

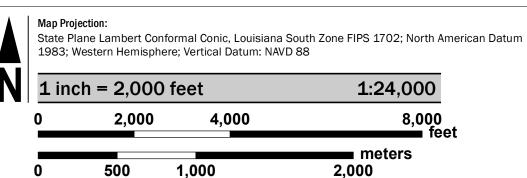
For community and countywide map dates refer to the Flood Insurance Study Report for this jurisdiction.

To determine if flood insurance is available in this community, contact your Insurance agent or call the National Flood Insurance Program at 1-800-638-6620.

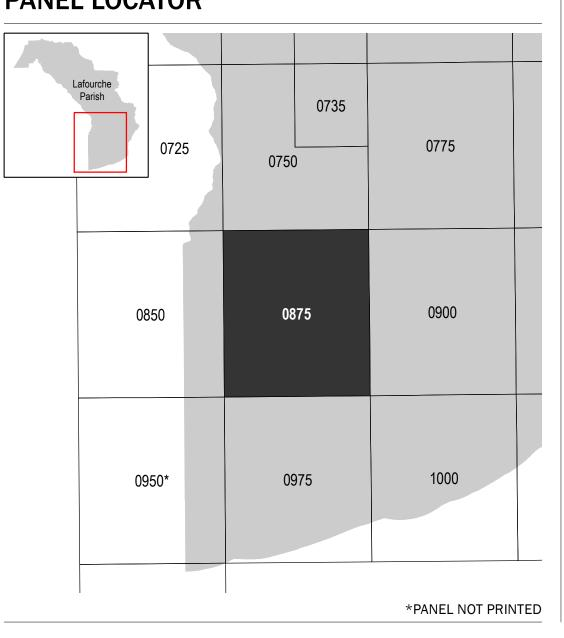
Base map information shown on the FIRM was derived from digital data obtained from the Louisiana Department of Transportation and Development, dated 2020; the U.S. Bureau of Land Management, dated 2020; the U.S. Geological Survey, dated 2020; the U.S. Department of Agriculture Farm Service Agency, dated 2019; the U.S. Army Corp of Engineers, dated 2020; the Louisiana Oil Spill Coordinator's Office, dated 2006; and the Federal Emergency Management Agency, dated 2020.

Coastal Barrier Resources System (CBRS) areas and "otherwise protected areas" (OPAs) are no longer shown on this map panel, but still may be present in this community. Current information on these areas is provided by the U.S. Fish & Wildlife Service (FWS). NFIP flood insurance is not available within CBRS areas for structures that are built or substantially improved on or after the dates indicated by FWS. Users should reference the most up-to-date information provided by FWS to determine NFIP insurance eligibility. The official maps and additional information regarding CBRS areas are provided on the FWS website at: www.fws.gov/cbra. FEMA also includes the official boundaries from FWS on our interactive and dynamic flood maps available through the FEMA Map

SCALE



PANEL LOCATOR



NATIONAL FLOOD INSURANCE PROGRAM

FLOOD INSURANCE RATE MAP LAFOURCHE PARISH, LOUISIANA

PANEL 875 OF 1050

Panel Contains: COMMUNITY

National Flood Insurance Program

FEMA

LAFOURCHE PARISH

NUMBER PANEL SUFFIX 225202 0875

PRELIMINARY 6/16/2021

> **VERSION NUMBER** 2.6.4.6 **MAP NUMBER** 22057C0875E **EFFECTIVE DATE**