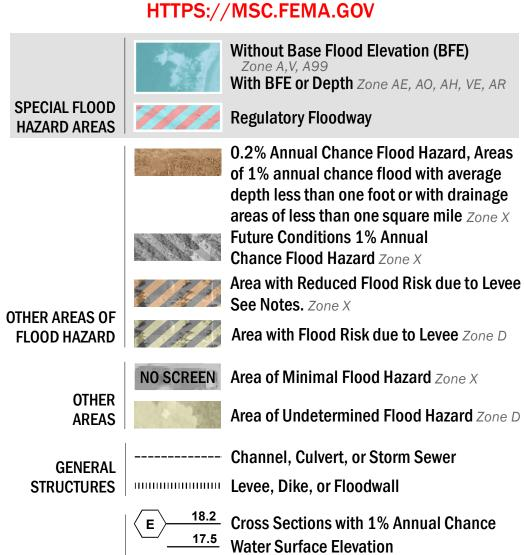


SEE FIS REPORT FOR DETAILED LEGEND AND INDEX MAP FOR FIRM PANEL LAYOUT THE INFORMATION DEPICTED ON THIS MAP AND SUPPORTING **DOCUMENTATION ARE ALSO AVAILABLE IN DIGITAL FORMAT AT**



(8) ---- Coastal Transect

OTHER

FEATURES

----- Coastal Transect Baseline

—- Profile Baseline

Hydrographic Feature

Jurisdiction Boundary

Base Flood Elevation Line (BFE)

Limit of Study

Flood Insurance Program at 1-800-638-6620.

and has a 1- meter ground sample distance.

In cooperation with the Federal Emergency Management Agency (FEMA) and local communities in Kentucky, this Flood Insurance Rate Map was developed by the Kentucky Division of Water in a digital statewide format to assist communities in their efforts to minimize the loss of property and life through effectively managing development in floodprone areas. The State of Kentucky has implemented a long term approach to floodplain management to reduce the impacts of flooding. This is demonstrated by the State's commitment to map floodplain areas at the local level. As part of this effort, the Kentucky Division of Water is working closely with FEMA as a Cooperating Technical Partner to produce and maintain this digital FIRM.

For information and questions about this Flood Insurance Rate Map (FIRM), available products associated with this FIRM, including historic versions, the current map date for each FIRM panel, how to order products, or the

National Flood Insurance Program (NFIP) in general, please call the FEMA Mapping and Insurance exchange at 1-877-FEMA-MAP (1-877-336-2627) or visit the FEMA Flood Map Service Center website at https://msc.fema.gov. Available products may include previously issued Letters of Map Change, a Flood

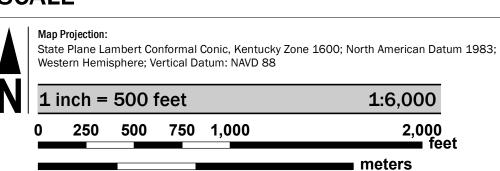
Insurance Study Report, and/or digital versions of this map. Many of these products can be ordered or obtained

Communities annexing land on adjacent FIRM panels must obtain a current copy of the adjacent panel as well as the current FIRM Index. These may be ordered directly from the Flood Map Service Center at the number listed

To determine if flood insurance is available in this community, contact your Insurance agent or call the National

Base map information shown on this FIRM was provided in digital format by the State of Kentucky, Division of Geographic Information (DGI) dated 2014-2017. Ortho imagery was originally produced by USDA-NAIP in 2016

For community and countywide map dates refer to the Flood Insurance Study Report for this jurisdiction.

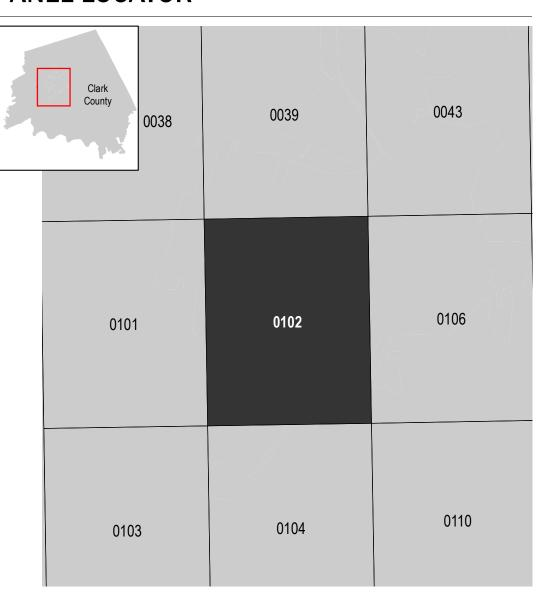


500

250

PANEL LOCATOR

125



NATIONAL FLOOD INSURANCE PROGRAM

FLOOD INSURANCE RATE MAP CLARK COUNTY, **KENTUCKY**

PANEL 102 OF 210

Panel Contains: COMMUNITY CLARK COUNTY

National Flood Insurance Program

FEMA

NUMBER PANEL SUFFIX 210278 210056 WINCHESTER, CITY OF

PRELIMINARY 10/13/2022



Federal Emergency Management Agency

VERSION NUMBER

2.5.3.6

MAP NUMBER

21049C0102D

