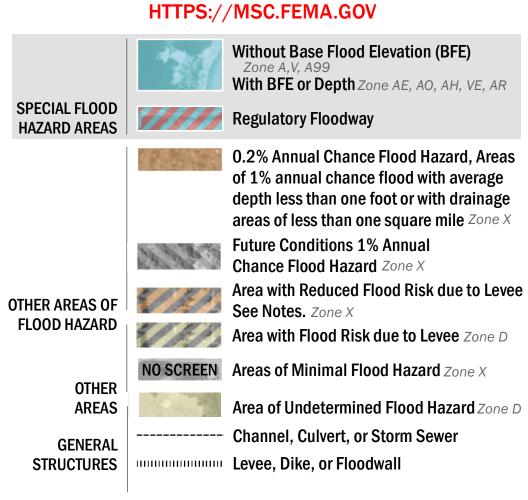


SEE FIS REPORT FOR DETAILED LEGEND AND INDEX MAP FOR FIRM PANEL LAYOUT THE INFORMATION DEPICTED ON THIS MAP AND SUPPORTING **DOCUMENTATION ARE ALSO AVAILABLE IN DIGITAL FORMAT AT** 



18.2 Cross Sections with 1% Annual Chance

17.5 Water Surface Elevation

**Coastal Transect** 

—- Profile Baseline

**Coastal Transect Baseline** 

Hydrographic Feature

**Jurisdiction Boundary** 

----- 513 ---- Base Flood Elevation Line (BFE)

Limit of Study

OTHER

**FEATURES** 

For information and questions about this Flood Insurance Rate Map (FIRM), available products associated with this FIRM, including historic versions, the current map date for each FIRM panel, how to order products, or the National Flood Insurance Program (NFIP) in general, please call the FEMA Map Information eXchange at 1-877-FEMA-MAP (1-877-336-2627) or visit the FEMA Flood Map Service Center website at https://msc.fema.gov. Available products may include previously issued Letters of Map Change, a Flood Insurance Study Report, and/or digital versions of this map. Many of these products can be ordered or obtained directly from the website.

Communities annexing land on adjacent FIRM panels must obtain a current copy of the adjacent panel as well as the current FIRM Index. These may be ordered directly from the Flood Map Service Center at the number listed


To determine if flood insurance is available in this community, contact your Insurance agent or call the National Flood Insurance Program at 1-800-638-6620.

For community and countywide map dates refer to the Flood Insurance Study Report for this jurisdiction.

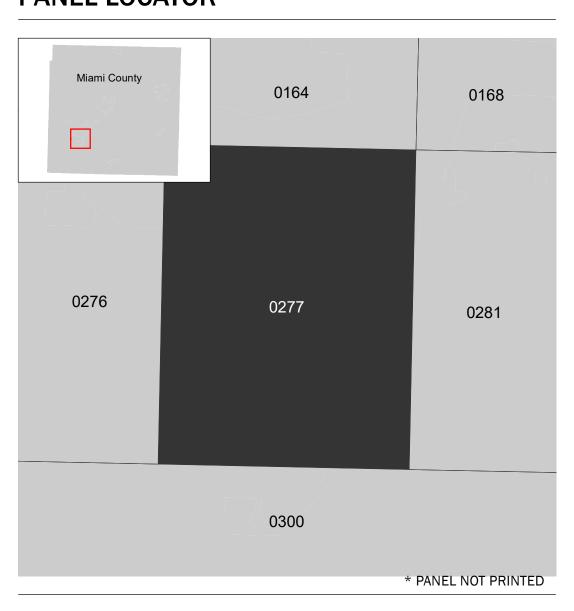
Base map information shown on this FIRM was provided in digital format by the USDA Farm Service Agency

(FSA). This information was derived from digital orthophotography dated 2014.

ACCREDITED LEVEE SYSTEM: Check with your local community to obtain more informationon the levee system(s) shown as providing flood hazard reduction on this panel. To mitigate flood hazards in residual risk areas, property ownersand residents are encouraged to review the community's emergency preparedness plan and to consider flood insurance and floodproofing, or other risk reduction measures. For more information on flood insurance, interested parties should visit www.fema.gov/flood-insurance.



## PANEL LOCATOR



NATIONAL FLOOD INSURANCE PROGRAM FLOOD INSURANCE RATE MAP

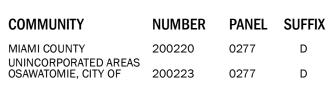
MIAMI COUNTY, KANSAS PANEL 277 OF 375



Panel Contains:

National Flood Insurance Program

FEMA



**PRELIMINARY NOVEMBER 29, 2022** 

> **VERSION NUMBER** 2.7.3.0 **MAP NUMBER** 20121C0277D MAP REVISED