

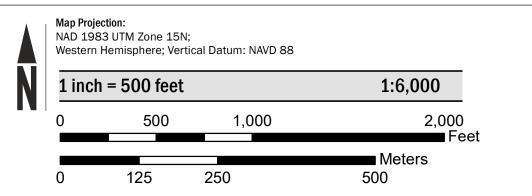
94° 58' 07.5"

FLOOD HAZARD INFORMATION

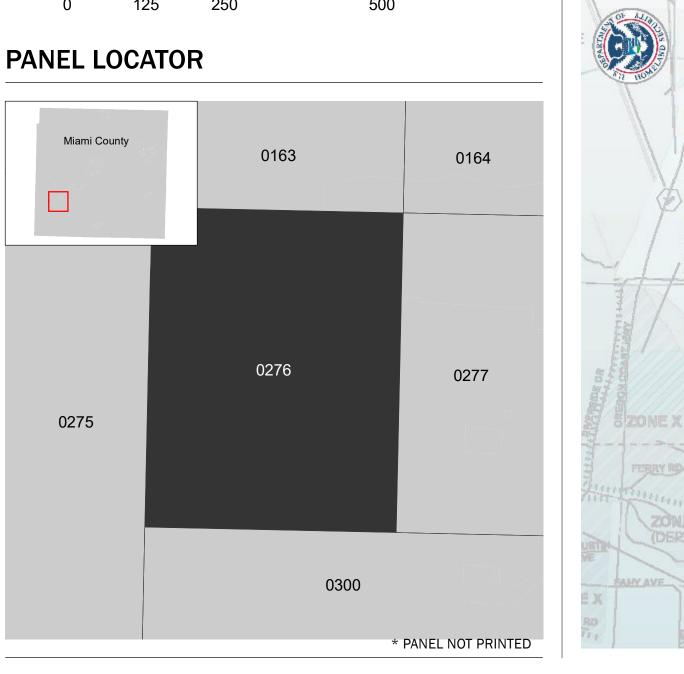
NOTES TO USERS

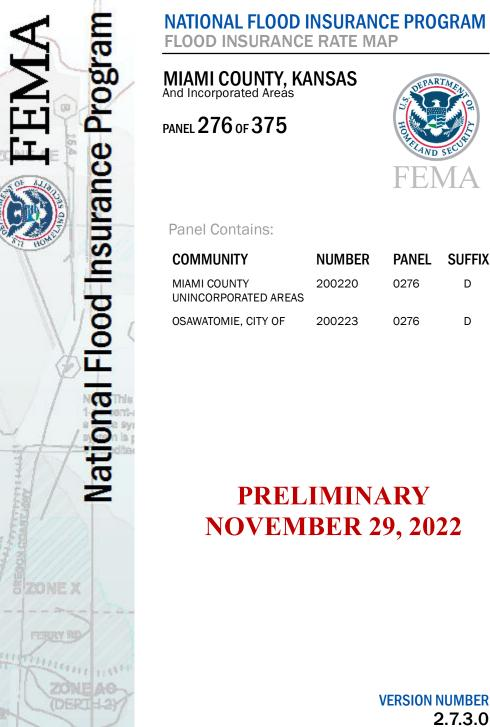
For information and questions about this Flood Insurance Rate Map (FIRM), available products associated SEE FIS REPORT FOR DETAILED LEGEND AND INDEX MAP FOR FIRM PANEL LAYOUT with this FIRM, including historic versions, the current map date for each FIRM panel, how to order THE INFORMATION DEPICTED ON THIS MAP AND SUPPORTING products, or the National Flood Insurance Program (NFIP) in general, please call the FEMA Map Information eXchange at 1-877-FEMA-MAP (1-877-336-2627) or visit the FEMA Flood DOCUMENTATION ARE ALSO AVAILABLE IN DIGITAL FORMAT AT Map Service Center website at https://msc.fema.gov. Available products may include previously issued Letters of Map Change, a Flood Insurance Study Report, and/or digital versions of this map. HTTPS://MSC.FEMA.GOV Many of these products can be ordered or obtained directly from the website. Communities annexing land on adjacent FIRM panels must obtain a current copy of the adjacent panel as well as the current FIRM Index. These may be ordered directly from the Flood Map Service Center at the number listed Without Base Flood Elevation (BFE) above. Zone A,V, A99 With BFE or Depth Zone AE, AO, AH, VE, AR For community and countywide map dates refer to the Flood Insurance Study Report for this jurisdiction. SPECIAL FLOOD To determine if flood insurance is available in this community, contact your Insurance agent or call the National **Regulatory Floodway** HAZARD AREAS Flood Insurance Program at 1-800-638-6620. Base map information shown on this FIRM was provided in digital format by the USDA Farm Service Agency 0.2% Annual Chance Flood Hazard, Areas (FSA). This information was derived from digital orthophotography dated 2014. of 1% annual chance flood with average ACCREDITED LEVEE SYSTEM: Check with your local community to obtain more informationon the levee system(s) depth less than one foot or with drainage shown as providing flood hazard reduction on this panel. To mitigate flood hazards in residual risk areas, areas of less than one square mile Zone X property ownersand residents are encouraged to review the community's emergency preparedness plan and to consider flood insurance and floodproofing, or other risk reduction measures. Future Conditions 1% Annual For more information on flood insurance, interested parties should visit www.fema.gov/flood-insurance. 1140 Chance Flood Hazard Zone X Area with Reduced Flood Risk due to Levee 1/2 **OTHER AREAS OF** See Notes. Zone X FLOOD HAZARD Area with Flood Risk due to Levee Zone D 1 kg **NO SCREEN** Areas of Minimal Flood Hazard *zone X* OTHER Area of Undetermined Flood Hazard Zone D AREAS ----- Channel, Culvert, or Storm Sewer GENERAL Levee, Dike, or Floodwall STRUCTURES <u>18.2</u> Cross Sections with 1% Annual Chance < E (<u>17.5</u> Water Surface Elevation (8) **Coastal Transect Coastal Transect Baseline** _____ -- Profile Baseline _____ Hydrographic Feature ----- Base Flood Elevation Line (BFE) Limit of Study OTHER Jurisdiction Boundary FEATURES

SCALE



PANEL LOCATOR







COMMUNITY	NUMBER	PANEL	SUFFIX
MIAMI COUNTY UNINCORPORATED AREAS	200220	0276	D
OSAWATOMIE, CITY OF	200223	0276	D

PRELIMINARY NOVEMBER 29, 2022

VERSION NUMBER 2.7.3.0

MAP NUMBER 20121C0276D

MAP REVISED