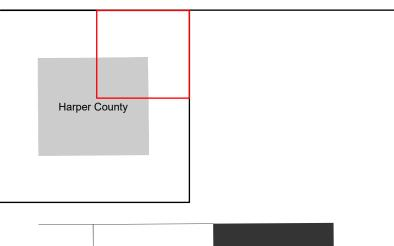
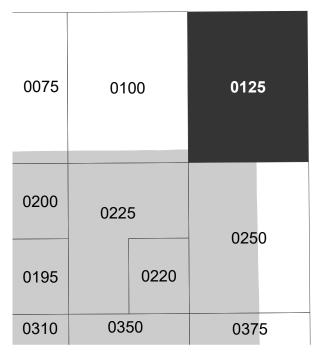


Basemap information shown on this FIRM was provided in digital format by the United States Geological Survey (USGS). The basemap shown is the USGS National Map: Orthoimagery. Last refreshed October, 2020.

Note: Some Special Flood Hazard Areas with elevations may not appear with elevation labels if the Base Flood Elevation or Cross-section line which communicates the elevation for the location appears on the adjacent panel. Please see the Panel Locator Diagram on this map panel to determine the adjacent panel and find the elevation feature there, or alternatively use the Flood Insurance Study report for detailed elevations by flood source.

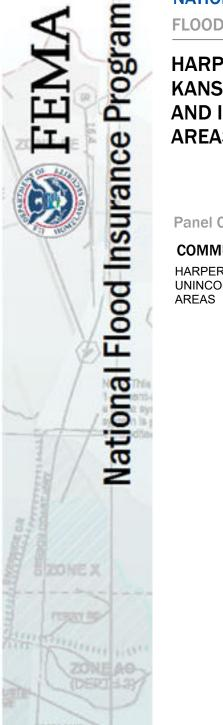
PANEL LOCATOR





Panel Contains:

COMMUNITY HARPER COUNTY UNINCORPORATED 200125 0125 C



NUMBER PANEL SUFFIX

MAP NUMBER 20077C0125C

Prelim Issue Date: 06/23/2023

EFFECTIVE DATE