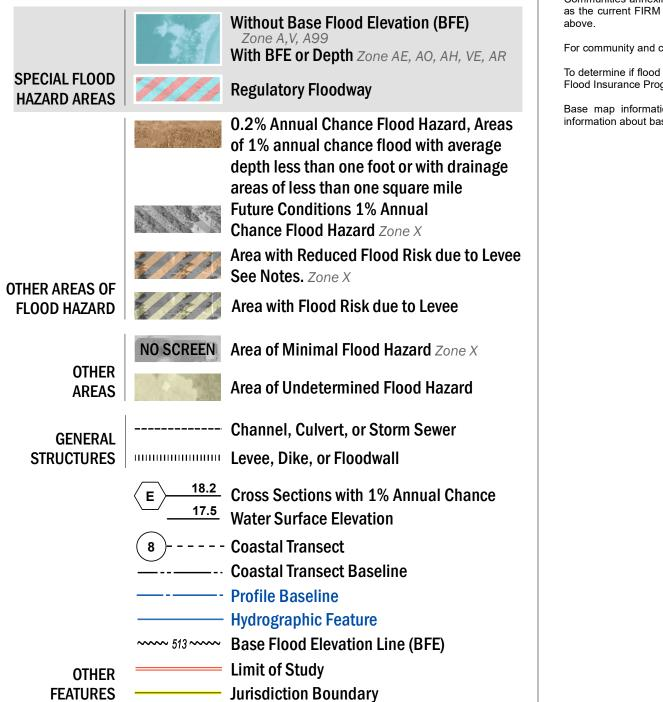


38° 22' 30"

#### 821<sup>000m</sup>E <sup>8</sup>19<sup>00</sup> <sup>0m</sup>E 20°° ""E <sup>8</sup>18<sup>000m</sup>E 95° 22' 30"

### **FLOOD HAZARD INFORMATION**

#### SEE FIS REPORT FOR DETAILED LEGEND AND INDEX MAP FOR FIRM PANEL LAYOUT THE INFORMATION DEPICTED ON THIS MAP AND SUPPORTING DOCUMENTATION ARE ALSO AVAILABLE IN DIGITAL FORMAT AT HTTP://MSC.FEMA.GOV



# **NOTES TO USERS**

For information and questions about this map, available products associated with this FIRM including historic versions of this FIRM, how to order products or the National Flood Insurance Program in general, please call the FEMA Map Information eXchange at 1-877-FEMA-MAP (1-877-336-2627) or visit the FEMA Map Service Center website at http://msc.fema.gov. Available products may include previously issued Letters of Map Change, a Flood Insurance Study Report, and/or digital versions of this map. Many of these products can be ordered or obtained directly from the website. Users may determine the current map date for each FIRM panel by visiting the FEMA Map Service Center website or by calling the FEMA Map Information eXchange.


Communities annexing land on adjacent FIRM panels must obtain a current copy of the adjacent panel as well as the current FIRM Index. These may be ordered directly from the Map Service Center at the number listed

For community and countywide map dates refer to the Flood Insurance Study report for this jurisdiction.

To determine if flood insurance is available in the community, contact your Insurance agent or call the National Flood Insurance Program at 1-800-638-6620.

Base map information shown on the FIRM was provided by Franklin County, Kansas dated 2017. For information about base, maps refer to Section 6.2 "Base Map" in this FIS Report.


## SCALE



## PANEL LOCATOR



#### NATIONAL FLOOD INSURANCE PROGRAM FLOOD INSURANCE RATE MAP





OMMUNITY	NUMBER	PANEL	SUFFIX
RANKLIN COUNTY	200565	0325	Е
RINCETON, CITY OF	200106	0325	Е
ICHMOND, CITY OF	200873	0325	Е

# **PRELIMINARY** 6/9/2020

**VERSION NUMBER** 2.4.3.5

MAP NUMBER 20059C0325E

**MAP REVISED**