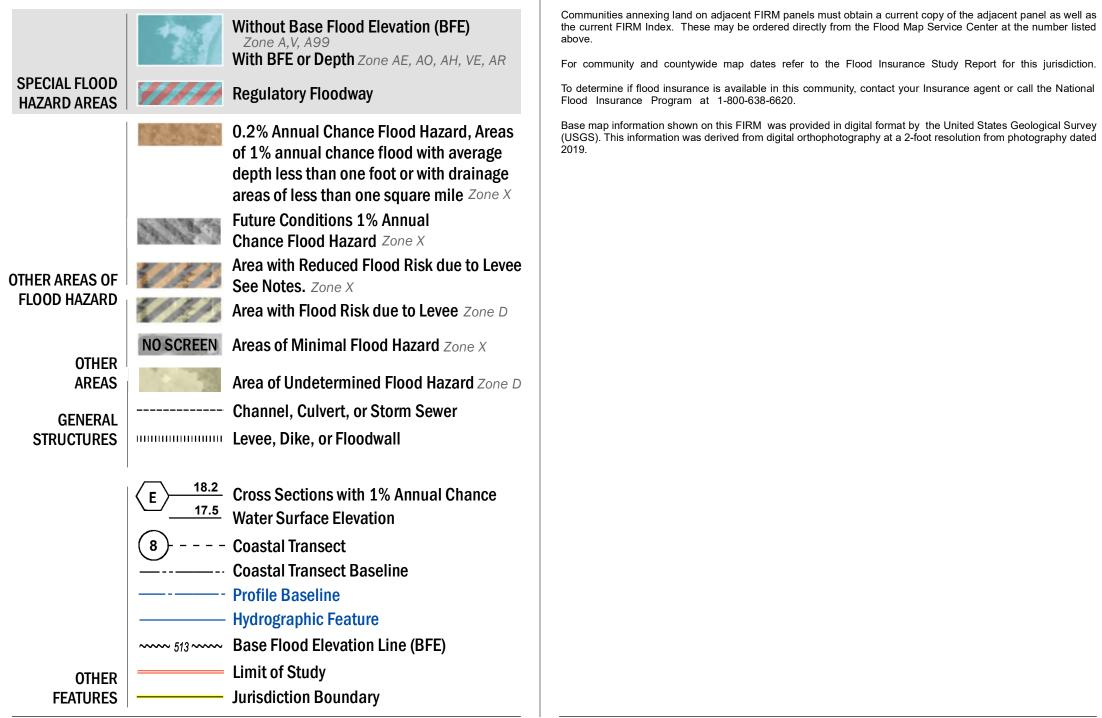


95° 52' 30"

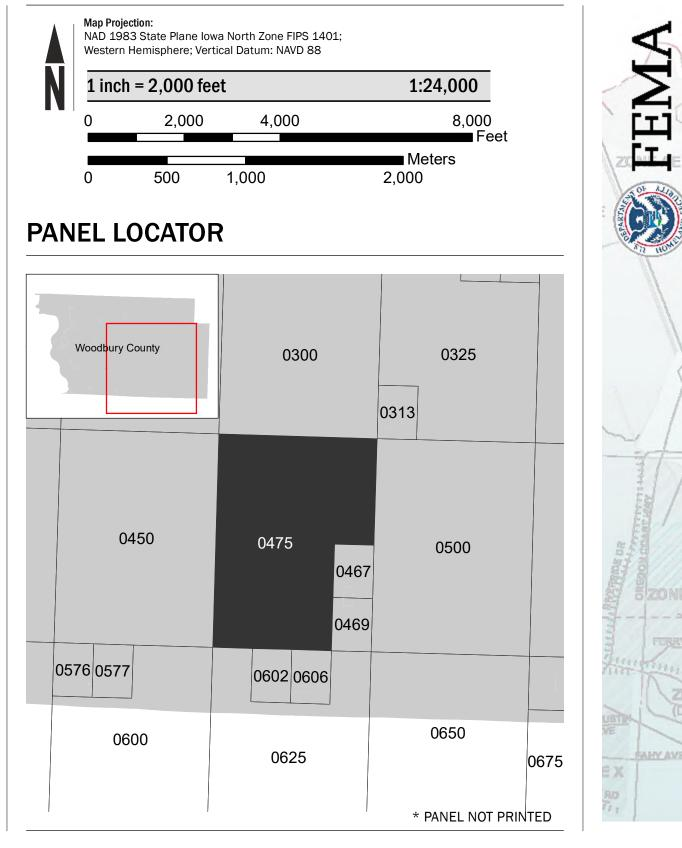
## **FLOOD HAZARD INFORMATION**

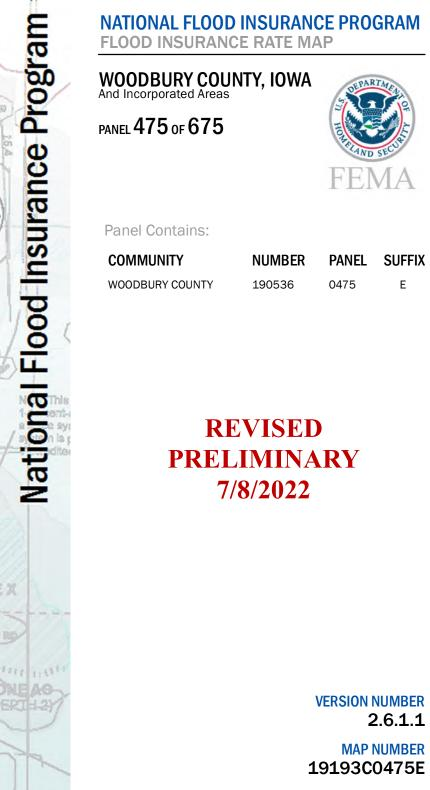
## **NOTES TO USERS**

For information and questions about this Flood Insurance Rate Map (FIRM), available products associated SEE FIS REPORT FOR DETAILED LEGEND AND INDEX MAP FOR FIRM PANEL LAYOUT with this FIRM, including historic versions, the current map date for each FIRM panel, how to order THE INFORMATION DEPICTED ON THIS MAP AND SUPPORTING products, or the National Flood Insurance Program (NFIP) in general, please call the FEMA Mapping and Insurance eXchange at 1-877-FEMA-MAP (1-877-336-2627) or visit the FEMA Flood DOCUMENTATION ARE ALSO AVAILABLE IN DIGITAL FORMAT AT Map Service Center website at https://msc.fema.gov. Available products may include previously issued Letters of Map Change, a Flood Insurance Study Report, and/or digital versions of this map. HTTPS://MSC.FEMA.GOV Many of these products can be ordered or obtained directly from the website.



## SCALE





MAP REVISED

Е