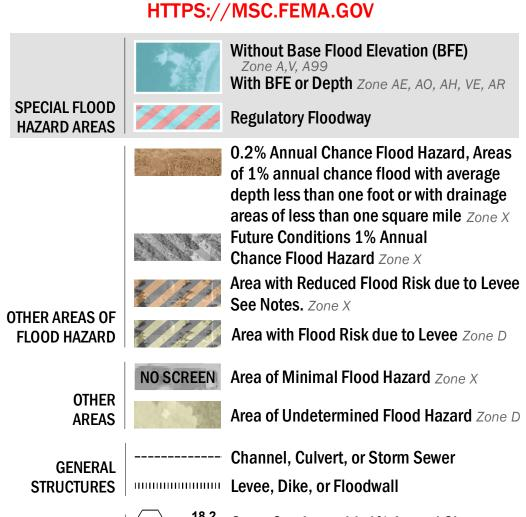


FLOOD HAZARD INFORMATION

SEE FIS REPORT FOR ZONE DESCRIPTIONS AND INDEX MAP THE INFORMATION DEPICTED ON THIS MAP AND SUPPORTING **DOCUMENTATION ARE ALSO AVAILABLE IN DIGITAL FORMAT AT**



18.2 Cross Sections with 1% Annual Chance 17.5 Water Surface Elevation 8 ---- Coastal Transect —--- Coastal Transect Baseline — - Profile Baseline - Hydrographic Feature **Base Flood Elevation Line (BFE)** Limit of Study OTHER **Jurisdiction Boundary FEATURES**


NOTES TO USERS

For information and questions about this map, available products associated with this FIRM including historic versions of this FIRM, how to order products or the National Flood Insurance Program in general, please call the FEMA Map Information eXchange at 1-877-FEMA-MAP (1-877-336-2627) or visit the FEMA Map Service Center website at http://msc.fema.gov. Available products may include previously issued Letters of Map Change, a Flood Insurance Study Report, and/or digital versions of this map. Many of these products can be ordered or obtained directly from the website. Users may determine the current map date for each FIRM panel by visiting the FEMA Map Service Center website or by calling the FEMA Map Information eXchange.

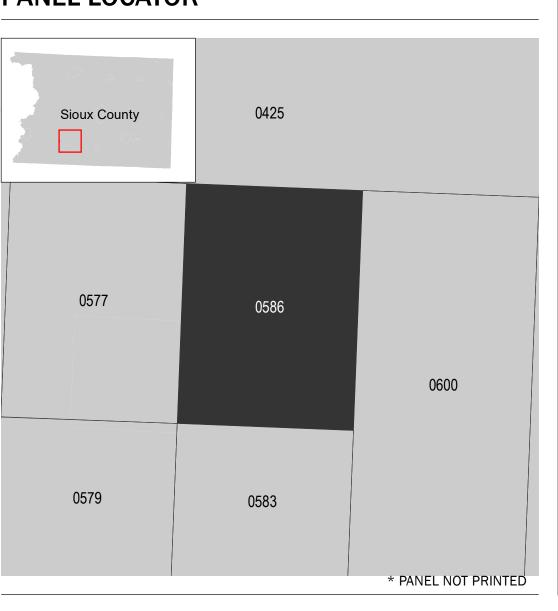
Communities annexing land on adjacent FIRM panels must obtain a current copy of the adjacent panel as well as the current FIRM Index. These may be ordered directly from the Map Service Center at the number listed above. For community and countywide map dates refer to the Flood Insurance Study report for this jurisdiction. To determine if flood insurance is available in the community, contact your Insurance agent or call the National

Flood Insurance Program at 1-800-638-6620. Base map infomation shown on this FIRM was provided in digital format by the lowa Department of Natural Resources and Iowa Department of Transportation, dated 2014 or earlier.

SCALE



PANEL LOCATOR



National Flood Insurance Program FEMA 5 ZONE X

NATIONAL FLOOD INSURANCE PROGRAM

FLOOD INSURANCE RATE MAP SIOUX COUNTY, IOWA and Incorporated Areas

PANEL 586 OF 700



Panel Contains:

COMMUNITY NUMBER PANEL SUFFIX IRETON, CITY OF 190511 0586 SIOUX COUNTY 190906 0586

> **PRELIMINARY** 5/29/2020

> > **VERSION NUMBER** 2.4.3.0 **MAP NUMBER** 19167C0586D **EFFECTIVE DATE**