

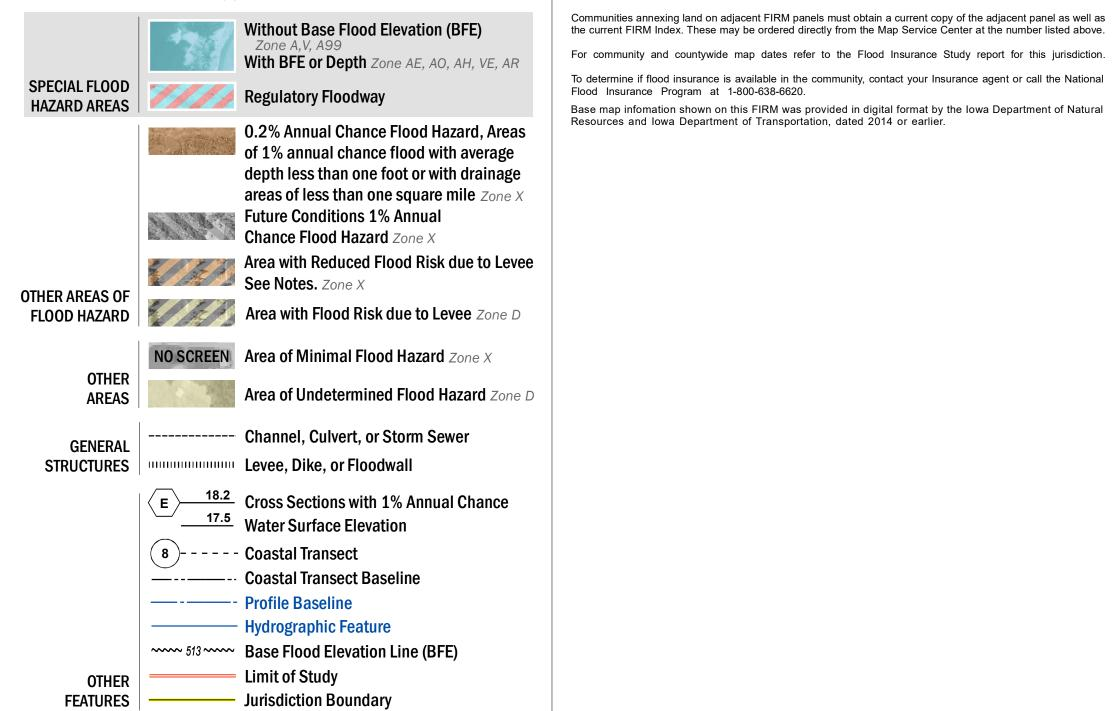
42° 52' 30"

96° 22' 30"

FEMA

FLOOD HAZARD INFORMATION

SEE FIS REPORT FOR ZONE DESCRIPTIONS AND INDEX MAP THE INFORMATION DEPICTED ON THIS MAP AND SUPPORTING DOCUMENTATION ARE ALSO AVAILABLE IN DIGITAL FORMAT AT HTTPS://MSC.FEMA.GOV



NOTES TO USERS

For information and questions about this map, available products associated with this FIRM including

historic versions of this FIRM, how to order products or the National Flood Insurance Program in general,


please call the FEMA Map Information eXchange at 1-877-FEMA-MAP (1-877-336-2627) or visit the FEMA Map Service Center website at http://msc.fema.gov. Available products may include previously issued Letters

of Map Change, a Flood Insurance Study Report, and/or digital versions of this map. Many of these products

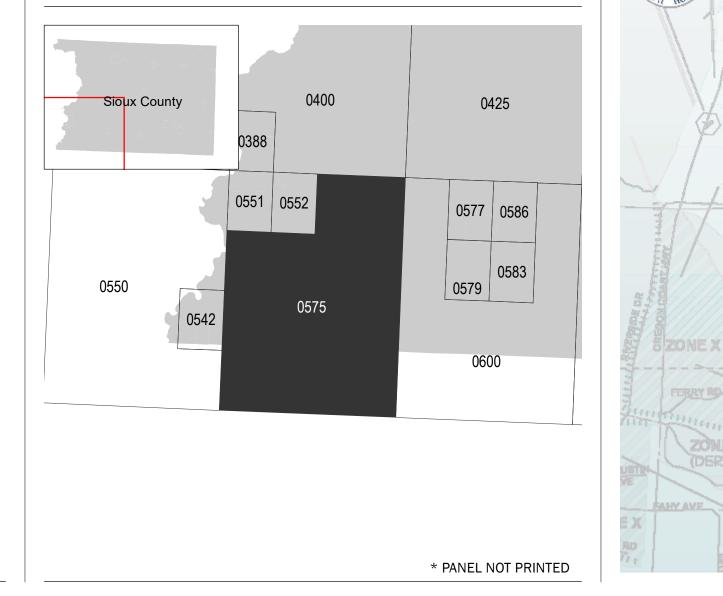
can be ordered or obtained directly from the website. Users may determine the current map date for each

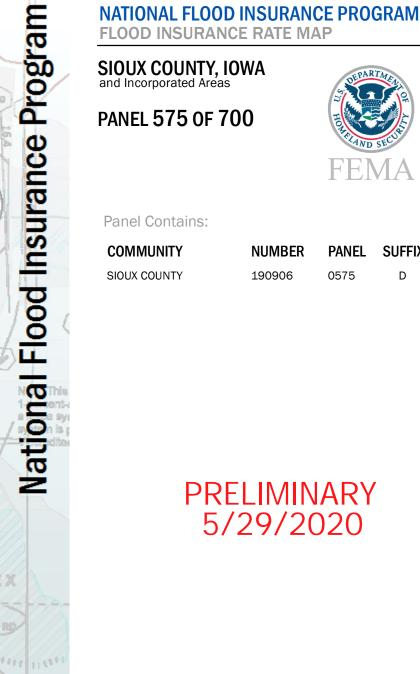
FIRM panel by visiting the FEMA Map Service Center website or by calling the FEMA Map Information eXchange.

SCALE



PANEL LOCATOR







COMMUNITY	NUMBER	PANEL	SUFFIX
SIOUX COUNTY	190906	0575	D

PRELIMINARY 5/29/2020

VERSION NUMBER 2.4.3.0

MAP NUMBER 19167C0575D

EFFECTIVE DATE